Reference: TR 165-17

- Location: Oriental Parade and Evans Bay Parade, between the intersection with Carlton Gore Road (incl.) and the National Institute of Water and Atmospheric Research (NIWA) entrance at 301 Evans Bay Parade (incl.)
- **Proposal:** Cycle path and associated parking, bus stop, pedestrian crossing, traffic lane, intersection, shared path, footpath, and driveway changes
- **Information:** Wellington City Council (the Council) is working to make cycling safer and more convenient for people travelling on bikes. Over recent years, the Council has committed a significant amount of capital funding to cycleway development through its Long Term Plan and Annual Plan processes. The investment aims to contribute towards cycling becoming "safer and more convenient" by increasing the level of service for people who ride bikes and to encourage more people to cycle.

The Council has been working with a local stakeholder comprised Working Group since early April 2017 to identify cycling options that maximise benefits for all users and, in particular, improve the level of service for people who travel by bike. The route discussed extends from the Carlton Gore Road intersection with Oriental Parade, running east along Oriental Parade to Evans Bay Parade, and then south along Evans Bay Parade to the north side of the intersection with Cobham Drive (State Highway 1). The Working Group attended a series of five workshops between April and July 2017 to identify issues and opportunities, develop community objectives, and refine a long list of design options down to a short list to put forward for feedback from the wider community. Two community open days were held at the ASB Centre in Kilbirnie on Wednesday 6 September and Saturday 9 September 2017. Two preferred options were taken forward for public feedback.

Public feedback indicated that a separated two-way cycle path on the seaward side of Oriental Parade and Evans Bay Parade was preferred. Upon more detailed cost review by the Council, the proposal has been amended to develop the route in phases. The initial phase will be to develop the northern section of the route from the Carlton Gore intersection with Oriental Parade, extending to the NIWA entrance at 301 Evans Bay Parade, north of Greta Point.

This report seeks approval to add a separated two-way cycle path to the seaward side of Oriental Parade and Evans Bay Parade, between the Oriental Parade and Carlton Gore Road intersection and the NIWA entrance at 301 Evans Bay Parade, and the required alterations and additions to parking, bus stops, pedestrian crossings, footpaths, intersections, driveways, and traffic lanes.

The following changes are proposed:

- Remove the existing on-road cycle lanes between the Oriental Parade and Carlton Gore Road intersection and the NIWA entrance at 301 Evans Bay Parade;
- Install a separated two-way cycle path on the seaward side of Oriental Parade and Evans Bay Parade, between the Oriental Parade and Carlton Gore Road intersection and the NIWA entrance at 301 Evans Bay Parade. The width of the cycle path will vary in width between 2.0 m to 3.0 m along the route;
- The separated cycle path is proposed to be raised above road level;
- Provide cycle path transition treatment to the east of Carlton Gore Road and

to the north of 301 Evans Bay Parade. These areas provide a transition for cyclists between the existing shared paths and the proposed cycle path;

- Alter footpath widths along the route, providing a typical width of 2.0 m, wider in some areas, with an absolute minimum width of 1.8 m in constrained areas;
- Provide two new pedestrian crossing facilities:
 - Zebra crossing at Balaena Bay, at 96 Evans Bay Parade; and
 - Zebra crossing at Kio Bay, at 212/214 Evans Bay Parade.
- Provide bus stop cycle bypasses behind bus stop pedestrian waiting platforms at southbound (seaward side) bus stop locations;
- Relocate six bus stops:
 - The *Evans Bay near Point Jerningham* southbound bus stop is proposed to be relocated 70 m north;
 - The Little Karaka Bay (opposite) northbound bus stop is proposed to be relocated from 48/50 Evans Bay Parade to 56/60 Evans Bay Parade and a bus shelter provided;
 - The *Evans Bay Parade at Balaena Bay* southbound bus stop is proposed to be relocated 20 m south;
 - The Evans Bay Parade near Weka Bay southbound bus stop is proposed to be relocated from opposite 128 Evans Bay Parade to opposite148 Evans Bay Parade;
 - The *Kio Bay (opposite)* northbound bus stop is proposed to be relocated from 212 Evans Bay Parade to 208 Evans Bay Parade; and
 - The *Evans Bay Parade near Kio Bay* southbound bus stop is proposed to be relocated 20 m south.
- Remove one bus stop:
 - The Evans Bay Parade (near 94) northbound bus stop.
- Alter traffic lane widths, providing a desirable width of 3.5 m, narrowing to a minimum width of 3.3 m where space is restricted, and widening around curves where necessary for larger vehicles and to maintain the route designation as an over-dimension vehicle route;
- Parking amendments, relocation, and removal with a resultant overall reduction of 15 spaces; and
- Provide urban design and landscaping improvements, such as landscape planting, increased seating and rest areas, bike parking, and increased access to public areas and the harbour.

Key dates:

1)	Advertisement in The Dominion Post newspaper	14 November 2017
2)	Feedback period closes	11 December 2017
3)	If no objections received, report sent to the City Strategy Committee for approval	ТВС
4)	If objections received, further consultation, amendment/s, or proceed with explanation as appropriate	

Legal Description:

Delete from Schedule B (Class Restricted Parking) of the Traffic Restrictions Schedule

Column One	Column Two	Column Three
Evans Bay Parade	Bus Stop, at all times	East side, commencing 2545.5 metres east of its intersection with Wellington Road and extending in a northerly direction following the eastern kerbline for 12 metres.
Evans Bay Parade	Bus Stop, at all times	East side, commencing 2827.5 metres east of its intersection with Wellington Road and extending in a northerly direction following the eastern kerbline for 12 metres.
Evans Bay Parade	Bus Stop, at all times	East side, commencing 3131 metres east of its intersection with Wellington Road and extending in a northerly direction following the eastern kerbline for 12 metres.
Evans Bay Parade	Bus Stop, at all times	North side, commencing 2040 metres east of its intersection with Wellington Road and extending in a westerly direction following the eastern kerbline for 16.5 metres.
Evans Bay Parade	Bus Stop, at all times	North side, commencing 3336.5 metres east of its intersection with Wellington Road and extending in a westerly direction following the eastern kerbline for 12 metres to its intersection with Oriental Parade.
Evans Bay Parade	Bus Stop, at all times	South side, commencing 85 metres south of its intersection with Maida Vale Road and extending in a westerly direction following the southern kerbline for 12 metres.
Evans Bay Parade	Bus Stop, at all times	West side, commencing 1539.5 metres west of its intersection with Rata Road and extending in a northerly direction following the western kerbline for 12 metres to its intersection with Maida Vale Road.
Evans Bay Parade	Bus Stop, at all times	West side, commencing 224.5 metres south of its intersection with Maida Vale Road and extending in a northerly direction following the western kerbline for 12 metres.
Evans Bay Parade	Bus Stop, at all times	West side, commencing 511.5 metres south of its intersection with Maida Vale Road and extending in a northerly direction following the southern kerbline for 12 metres.

Evans Bay Parade	Bus Stop, at all times	West side, commencing 665.5 metres south of its intersection with Maida Vale Road and extending in a northerly direction following the western kerbline for 12 metres.

Delete from Schedule I) (No	Stopping Restriction) of the	Traffic	Restrictions Schedule
------------------------	-------	----------------------	----------	---------	-----------------------

Column One	Column Two	Column Three
Oriental Parade	No Stopping, at all times	Southeast side, following the kerbline 202.5 metres northeast of its intersection with Carlton Gore Road (Grid Coordinates X=2660735.147996 m, Y=5989405.572124 m) and extending in a north-easterly direction for 6.5 metres.
Oriental Parade	No Stopping, at all times	Southeast side, following the kerbline 43 metres northeast of its intersection with Carlton Gore Road (Grid Coordinates X=2660735.147996 m, Y=5989405.572124 m) and extending in a north-easterly direction for 49 metres.
Oriental Parade	No Stopping, at all times	Southeast side, following the kerbline from its intersection with Carlton Gore Road (Grid Coordinates X=2660735.147996 m, Y=5989405.572124 m) and extending in a north-easterly direction for 12.5 metres.
Evans Bay Parade	No Stopping, at all times	East side, commencing 1522 metres from its intersection with Wellington Road and extending in a northerly direction following the eastern kerbline for 3 metres.
Evans Bay Parade	No Stopping, at all times	East side, commencing 1540 metres east of its intersection with Wellington Road and extending in a northerly direction following the eastern kerbline for 5 metres.
Evans Bay Parade	No Stopping, at all times	East side, commencing from the vehicle crossing of the Balaena Bay off street parking area (Grid Coordinates x= 1751018.0 m. y= 54273.7 m), and extending in a southerly direction following the eastern kerbline for 210 metres.

Evans Bay Parade	No Stopping, at all times	South side, commencing 1008.5
	, , , , , , , , , , , , , , , , , , ,	metres west of its intersection with Rata Road and extending in a westerly direction following the western kerbline for 5 metres.
Evans Bay Parade	No Stopping, at all times	South side, commencing 1066 metres west of its intersection with Rata Road and extending in a westerly direction following the western kerbline for 17 metres.
Evans Bay Parade	No Stopping, at all times	South side, commencing 1107 metres west of its intersection with Rata Road and extending in a westerly direction following the western kerbline for 18 metres.
Evans Bay Parade	No Stopping, at all times	West side of Evans Bay Parade, commencing 30m south east of its southern boundary of its intersection with Pahia Street and extending in an easterly direction following the western kerbline for 70m.
Evans Bay Parade	No Stopping, at all times	West side, commencing 1134.5 metres west of its intersection with Rata Road and extending in a northerly direction following the western kerbline for 15 metres.
Evans Bay Parade	No Stopping, at all times	West side, commencing 380m from its intersection with Maida Vale Road and extending in a northerly direction following the western kerbline for 18m.
Evans Bay Parade	No Stopping, at all times	West side, commencing 580m from its intersection with Maida Vale Road and extending in a northerly direction following the western kerbline for 51m.
Evans Bay Parade	No Stopping, at all times	West side, commencing 581.5 metres south of its intersection with Maida Vale Road and extending in a northerly direction following the western kerbline for 57 metres.

Column One	Column Two	Column Three
Evans Bay Parade	Bus Stop, at all times	East side, commencing 204 m south of its intersection with Oriental Parade (Grid coordinates X = 2661054.4 m Y = 5989641.3 m) and extending in a southerly direction following the eastern kerbline for 15 m.
Evans Bay Parade	Bus Stop, at all times	East side, commencing 458.5 m south of its intersection with Oriental Parade (Grid coordinates $X = 2661054.4$ m Y = 5989641.3 m) and extending in a southerly direction following the eastern kerbline for 15 m.
Evans Bay Parade	Bus Stop, at all times	East side, commencing 777.5 m south of its intersection with Oriental Parade (Grid coordinates $X = 2661054.4$ m Y = 5989641.3 m) and extending in a southerly direction following the eastern kerbline for 15 m.
Evans Bay Parade	Bus Stop, at all times	East side, commencing 1116.5 m south of its intersection with Oriental Parade (Grid coordinates X = 2661054.4 m Y = 5989641.3 m) and extending in a southerly direction following the eastern kerbline for 15 m.
Evans Bay Parade	Bus Stop, at all times	East side, commencing 1570.5 m south of its intersection with Oriental Parade (Grid coordinates X = 2661054.4 m Y = 5989641.3 m) and extending in a southerly direction following the eastern kerbline for 15 m.
Evans Bay Parade	Bus Stop, at all times	West side, commencing 257.5 m south of its intersection with Oriental Parade (Grid coordinates X = 2661053.3 m Y = 5989631.0 m) and extending in a southerly direction following the western kerbline for 15 m.
Evans Bay Parade	Bus Stop, at all times	West side, commencing 473.5 m south of its intersection with Oriental Parade (Grid coordinates X = 2661053.3 m Y = 5989631.0 m) and extending in a southerly direction following the western kerbline for 15 m.

Add to Schedule B (Class Restricted Parking) of the Traffic Restrictions Schedule

Absolutely Positively Wellington City Council Me Heke Ki Põneke

Evans Bay Parade	Bus Stop, at all times	West side, commencing 833.5 m south of its intersection with Oriental Parade (Grid coordinates X = 2661053.3 m Y = 5989631.0 m) and extending in a southerly direction following the western kerbline for 15 m.
Evans Bay Parade	Bus Stop, at all times	West side, commencing 121.5 m south of its intersection with Maida Vale Road (Grid coordinates X = 2661017.7 m, Y = 5988818.6 m) and extending in a southerly direction following the western kerbline for 15.5 m.
Evans Bay Parade	Bus Stop, at all times	West side, commencing 542.5 m south of its intersection with Maida Vale Road (Grid coordinates X = 2661017.7 m, Y = 5988818.6 m) and extending in a southerly direction following the western kerbline for 15 m.

Add to Schedule C (Direction, Placement and Lane Use) of the Traffic Restrictions Schedule

Column One	Column Two	Column Three
Oriental Parade	Shared Path (Two Way), at all times	North side, commencing 385 m west of its intersection with Evans Bay Parade (Grid coordinates X = 2661054.4 m, Y = 5989641.3 m) and extending in a westerly direction following the northern kerbline for 102.5 m.
Oriental Parade	Cycle Path (Two Way), at all times	North side, commencing at its intersection with Evans Bay Parade (Grid coordinates X = 2661054.4 m, Y = 5989641.3 m) and extending in a westerly direction following the northern kerbline for 385 m.
Evans Bay Parade	Cycle Path (Two Way), at all times	East side, commencing at its intersection with Oriental Parade (Grid coordinates X = 2661054.4 m, Y = 5989641.3 m) and extending in a southerly direction following the eastern kerbline for 1942 m.
Evans Bay Parade	Shared Path (Two Way), at all times	East side, commencing 1942 m south of its intersection with Oriental Parade (Grid coordinates X = 2661054.4 m, Y = 5989641.3 m) and extending in a southerly direction following the eastern kerbline for 135.5 m.

Column One	Column Two	Column Three
Oriental Parade	No Stopping, at all times	North side, commencing at its intersection with Evans Bay Parade (Grid coordinates X = 2661054.4 m, Y = 5989641.3 m) and extending in a westerly direction following the northern kerbline for 415 m.
Oriental Parade	No Stopping, at all times	South side, commencing at its intersection with Carlton Gore Road (Grid coordinates X = 2660735.2 m, Y = 5989405.4 m) and extending in a easterly direction following the southern kerbline for 12 m.
Oriental Parade	No Stopping, at all times	South side, commencing 42 m east of its intersection with Carlton Gore Road (Grid coordinates $X = 2660735.2 m$, $Y = 5989405.4 m$) and extending in a easterly direction following the southern kerbline for 57 m.
Oriental Parade	No Stopping, at all times	South side, commencing 198 m east of its intersection with Carlton Gore Road (Grid coordinates X = 2660735.2 m, Y = 5989405.4 m) and extending in a easterly direction following the southern kerbline for 99 m.
Oriental Parade	No Stopping, at all times	South side, commencing 341 m east of its intersection with Carlton Gore Road (Grid coordinates $X =$ 2660735.2 m, $Y =$ 5989405.4 m) and extending in a easterly direction following the southern kerbline for 66 m to its intersection with Evans Bay Parade.
Evans Bay Parade	No Stopping, at all times	East side, commencing at its intersection with Oriental Parade (Grid coordinates X = 2661054.4 m, Y = 5989641.3 m) and extending in a southerly direction following the eastern kerbline for 67 m.
Evans Bay Parade	No Stopping, at all times	East side, commencing 195 m south of its intersection with Oriental Parade (Grid coordinates X = 2661054.4 m, Y = 5989641.3 m) and extending in a southerly direction following the eastern kerbline for 9 m.

Add to Schedule D (No Stopping Restriction) of the Traffic Restrictions Schedule

Evans Bay Parade	No Stopping, at all times	East side, commencing 219 m south of its intersection with Oriental Parade (Grid coordinates $X = 2661054.4 m$, Y = 5989641.3 m) and extending in a southerly direction following the eastern kerbline for 239.5 m.
Evans Bay Parade	No Stopping, at all times	East side, commencing 473.5 m south of its intersection with Oriental Parade (Grid coordinates X = 2661054.4 m, Y = 5989641.3 m) and extending in a southerly direction following the eastern kerbline for 304.5 m.
Evans Bay Parade	No Stopping, at all times	East side, commencing 792.5 m south of its intersection with Oriental Parade (Grid coordinates X = 2661054.4 m, Y = 5989641.3 m) and extending in a southerly direction following the eastern kerbline for 18.5 m.
Evans Bay Parade	No Stopping, at all times	East side, commencing 814.5 m south of its intersection with Oriental Parade (Grid coordinates X = 2661054.4 m, Y = 5989641.3 m) and extending in a southerly direction following the eastern kerbline for 302 m.
Evans Bay Parade	No Stopping, at all times	East side, commencing 1131.5 m south of its intersection with Oriental Parade (Grid coordinates X = 2661054.4 m, Y = 5989641.3 m) and extending in a southerly direction following the eastern kerbline for 5 m.
Evans Bay Parade	No Stopping, at all times	East side, commencing 1267 m south of its intersection with Oriental Parade (Grid coordinates X = 2661054.4 m, Y = 5989641.3 m) and extending in a southerly direction following the eastern kerbline for 258.5 m.
Evans Bay Parade	No Stopping, at all times	East side, commencing 1529 m south of its intersection with Oriental Parade (Grid coordinates X = 2661054.4 m, Y = 5989641.3 m) and extending in a southerly direction following the eastern kerbline for 23 m.
Evans Bay Parade	No Stopping, at all times	East side, commencing 1561.5 m south of its intersection with Oriental Parade (Grid coordinates X = 2661054.4 m, Y = 5989641.3 m) and extending in a southerly direction following the eastern kerbline for 9 m.

		E () () () () () () () () () (
Evans Bay Parade	No Stopping, at all times	East side, commencing 1585.5 m south of its intersection with Oriental Parade (Grid coordinates X = 2661054.4 m, Y = 5989641.3 m) and extending in a southerly direction following the eastern kerbline for 126 m.
Evans Bay Parade	No Stopping, at all times	East side, commencing 1911.5 m south of its intersection with Oriental Parade (Grid coordinates X = 2661054.4 m, Y = 5989641.3 m) and extending in a southerly direction following the eastern kerbline for 77.5 m.
Evans Bay Parade	No Stopping, at all times	East side, commencing 2051 m south of its intersection with Oriental Parade (Grid coordinates X = 2661054.4 m, Y = 5989641.3 m) and extending in a southerly direction following the eastern kerbline for 30 m.
Evans Bay Parade	No Stopping, at all times	West side, commencing at its intersection with Oriental Parade (Grid coordinates X = 2661053.3 m, Y = 5989631.0 m) and extending in a southerly direction following the western kerbline for 225 m.
Evans Bay Parade	No Stopping, at all times	West side, commencing 252.5 m south of its intersection with Oriental Parade (Grid coordinates $X =$ 2661053.3 m, $Y =$ 5989631.0 m) and extending in a southerly direction following the western kerbline for 5 m.
Evans Bay Parade	No Stopping, at all times	West side, commencing 272.5 m south of its intersection with Oriental Parade (Grid coordinates X = 2661053.3 m, Y = 5989631.0 m) and extending in a southerly direction following the western kerbline for 86 m.
Evans Bay Parade	No Stopping, at all times	West side, commencing 468.5 m south of its intersection with Oriental Parade (Grid coordinates X = 2661053.3 m, Y = 5989631.0 m) and extending in a southerly direction following the western kerbline for 5 m.
Evans Bay Parade	No Stopping, at all times	West side, commencing 488.5 m south of its intersection with Oriental Parade (Grid coordinates X = 2661053.3 m, Y = 5989631.0 m) and extending in a southerly direction following the western kerbline for 9 m.

Evans Bay Parade	No Stopping, at all times	West side, commencing 550.5 m south of its intersection with Oriental Parade (Grid coordinates $X =$ 2661053.3 m, Y = 5989631.0 m) and extending in a southerly direction following the western kerbline for 100 m.
Evans Bay Parade	No Stopping, at all times	West side, commencing 694.5 m south of its intersection with Oriental Parade (Grid coordinates X = 2661053.3 m, Y = 5989631.0 m) and extending in a southerly direction following the western kerbline for 102 m.
Evans Bay Parade	No Stopping, at all times	West side, commencing 800 m south of its intersection with Oriental Parade (Grid coordinates X = 2661053.3 m, Y = 5989631.0 m) and extending in a southerly direction following the western kerbline for 19 m.
Evans Bay Parade	No Stopping, at all times	West side, commencing 828.5 m south of its intersection with Oriental Parade (Grid coordinates X = 2661053.3 m, Y = 5989631.0 m) and extending in a southerly direction following the western kerbline for 5 m.
Evans Bay Parade	No Stopping, at all times	West side, commencing 848.5 m south of its intersection with Oriental Parade (Grid coordinates X = 2661053.3 m, Y = 5989631.0 m) and extending in a southerly direction following the western kerbline for 9.5 m.
Evans Bay Parade	No Stopping, at all times	West side, commencing 870.5 m south of its intersection with Oriental Parade (Grid coordinates X = 2661053.3 m, Y = 5989631.0 m) and extending in a southerly direction following the western kerbline for 53 m.
Evans Bay Parade	No Stopping, at all times	West side, commencing at its intersection with Maida Vale Road (Grid coordinates X = 2661017.7 m, Y = 5988818.6 m) and extending in a southerly direction following the western kerbline for 47.5 m.
Evans Bay Parade	No Stopping, at all times	West side, commencing 116.5 m south of its intersection with Maida Vale Road (Grid coordinates X = 2661017.7 m, Y = 5988818.6 m) and extending in a southerly direction following the western kerbline for 5 m.

Absolutely Positively Wellington City Council Me Heke Ki Põneke

Evans Bay Parade	No Stopping, at all times	West side, commencing 137 m south of its intersection with Maida Vale Road (Grid coordinates X = 2661017.7 m, Y = 5988818.6 m) and extending in a southerly direction following the western kerbline for 253 m.
Evans Bay Parade	No Stopping, at all times	West side, commencing 537 m south of its intersection with Maida Vale Road (Grid coordinates $X =$ 2661017.7 m, $Y =$ 5988818.6 m) and extending in a southerly direction following the western kerbline for 5.5 m.
Evans Bay Parade	No Stopping, at all times	West side, commencing 557.5 m south of its intersection with Maida Vale Road (Grid coordinates X = 2661017.7 m, Y = 5988818.6 m) and extending in a southerly direction following the western kerbline for 15.5 m.
Evans Bay Parade	No Stopping, at all times	West side, commencing 576.5 m south of its intersection with Maida Vale Road (Grid coordinates X = 2661017.7 m, Y = 5988818.6 m) and extending in a southerly direction following the western kerbline for 505.5 m.

Add to Schedule H (Pedestrian Crossings) of the Traffic Restrictions Schedule

Column One	Column Two	Column Three
Evans Bay Parade	Pedestrian crossing	East side, commencing 811 m south of its intersection with Oriental Parade (Grid coordinates X = 2661054.4 m, Y = 5989641.3 m) and extending in a southerly direction following the eastern kerbline for 3.5 m.
Evans Bay Parade	Pedestrian crossing	East side, commencing 1525.5 m south of its intersection with Evans Bay Parade (Grid coordinates X = 2661054.4 m, Y = 5989641.3 m) and extending in a southerly direction following the eastern kerbline for 3.5 m.

Absolutely Positively Wellington City Council Me Heke Ki Põneke

Evans Bay	y Parade	Pedestrian crossing	West side, commencing 796.5 m south of its intersection with Oriental Parade (Grid coordinates X = 2661053.3 m, Y = 5989631.0 m) and extending in a southerly direction following the western kerbline for 3.5 m.
Evans Bay	y Parade	Pedestrian crossing	West side, commencing 573 m south of its intersection with Maida Vale Road (Grid coordinates X = 2661017.7 m, Y = 5988818.6 m) and extending in a southerly direction following the western kerbline for 3.5 m.
Prepared By:	Ryan Dunn	I	(Tonkin + Taylor Senior Transport Engineer)
Approved By:	Paul Barke	r	(Planning Manager, Network Improvements)

13 November 2017 Date:

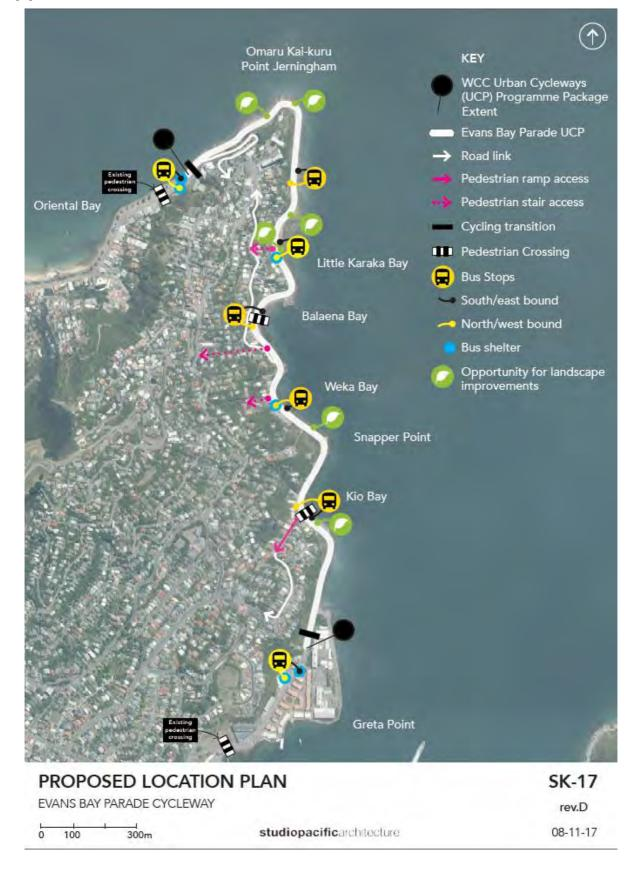
Approved By:

WCC Contact:

Daniel Cairncross Principal Transport Engineer Transport Network Team Wellington City Council 101 Wakefield Street / PO Box 2199, Wellington 6140 Phone:027 803 0340 Email: Daniel.Cairncross@wcc.govt.nz

Absolutely Positively Wellington City Council Me Heke Ki Põneke

Appendix A: Route Plan



Absolutely Positively Wellington City Council Me Heke Ki Põneke

Appendix B: Artist Impressions



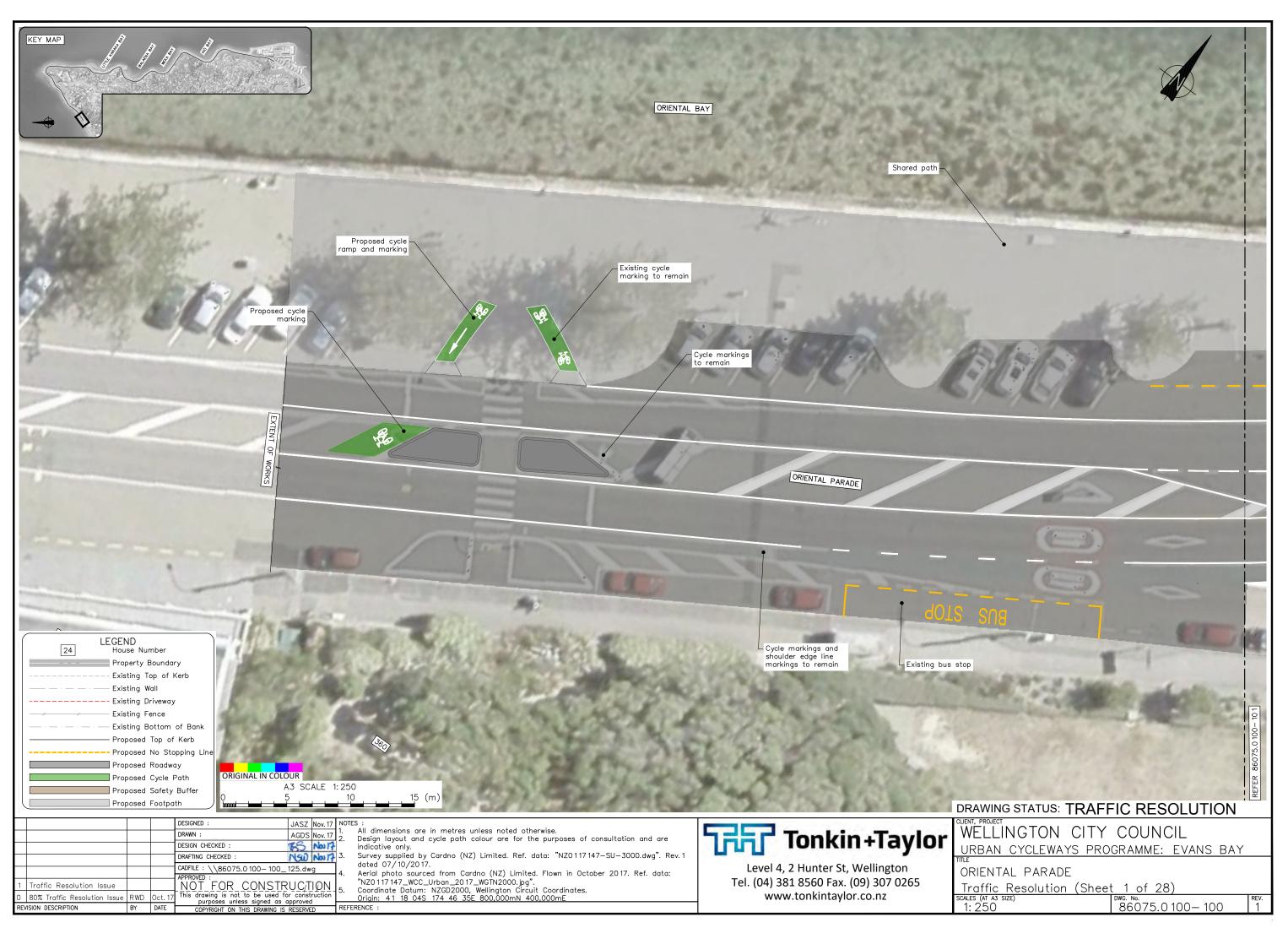
Figure 1: Artist Impression — Oriental Bay

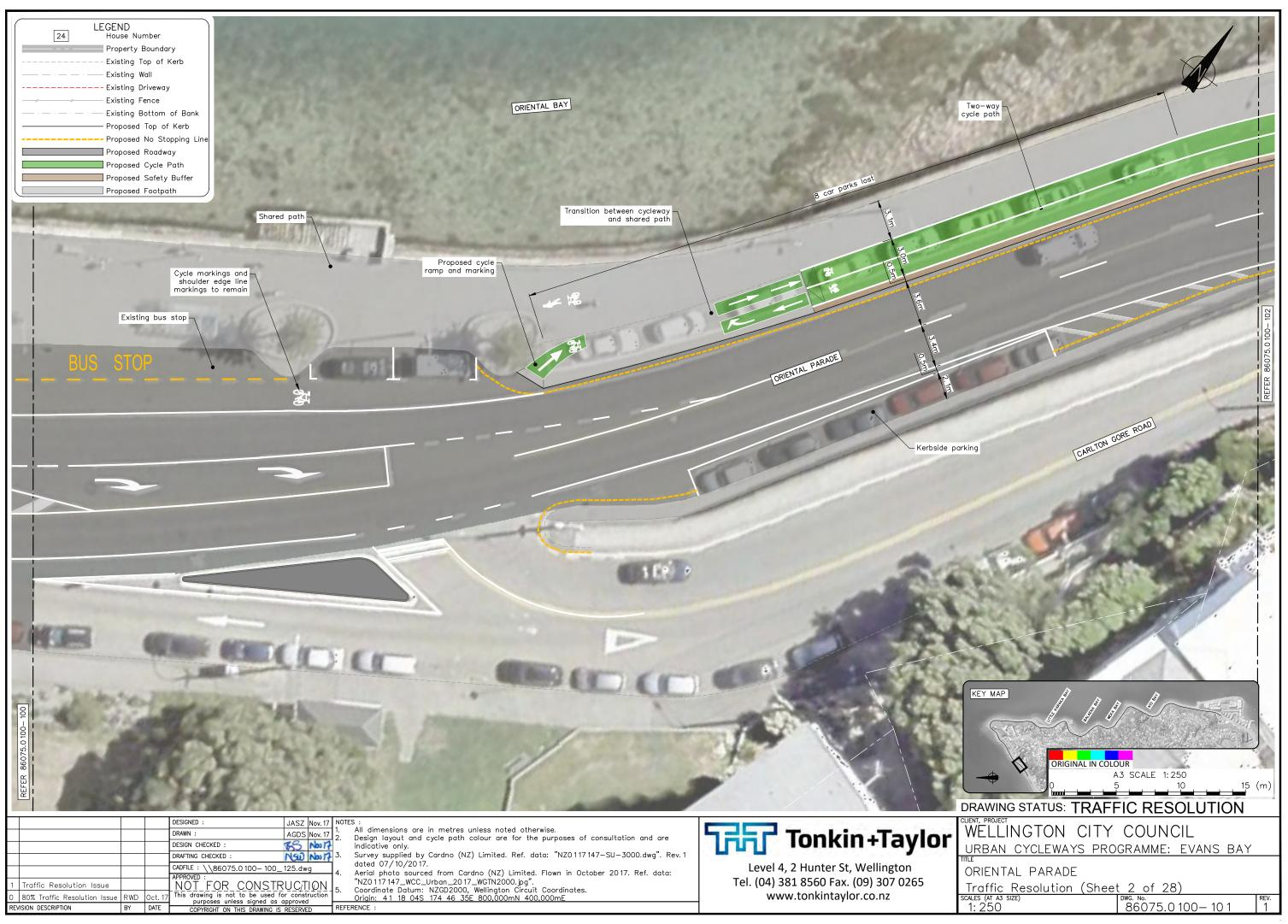


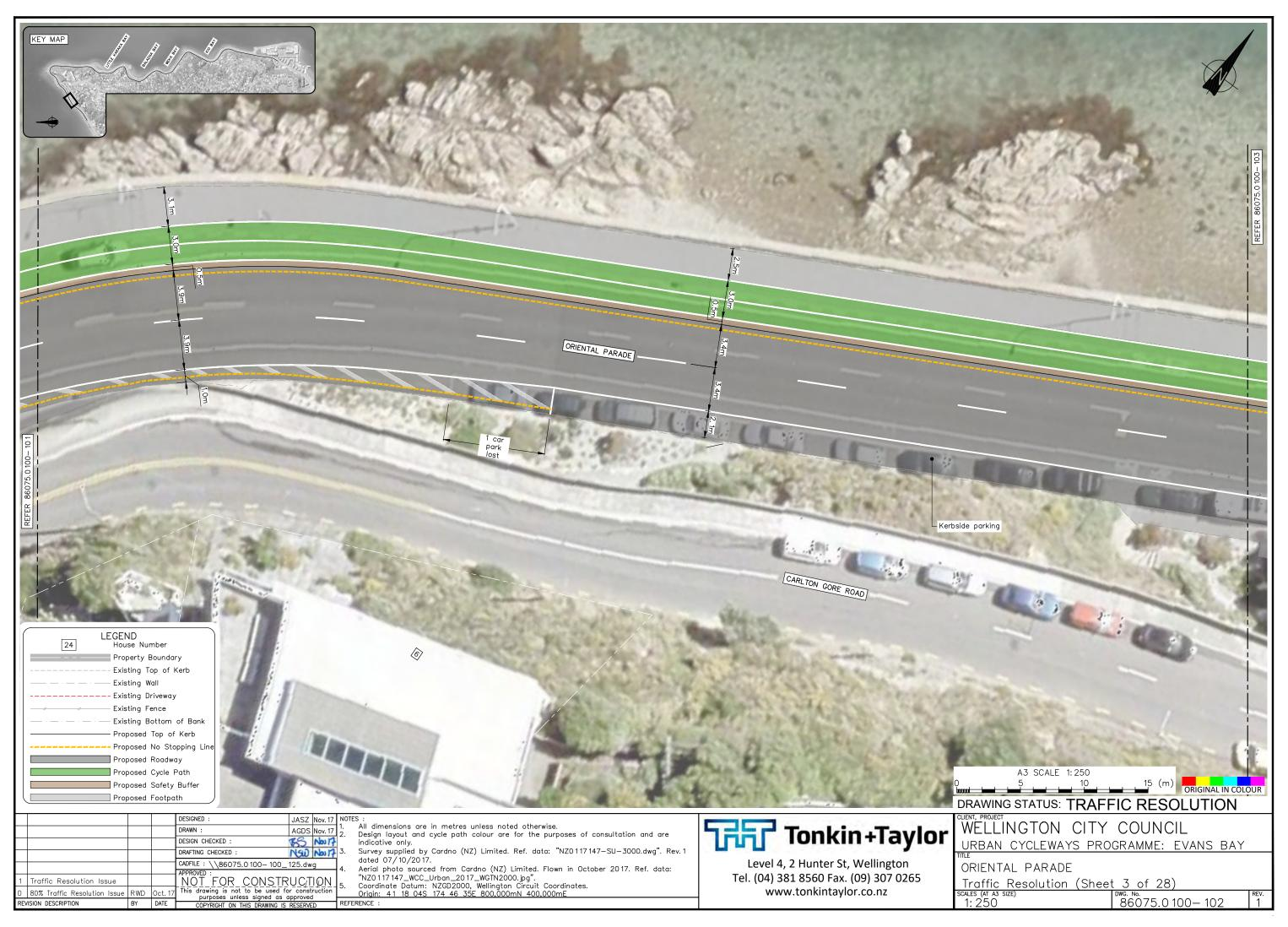
Figure 2: Artist Impression — Weka Bay

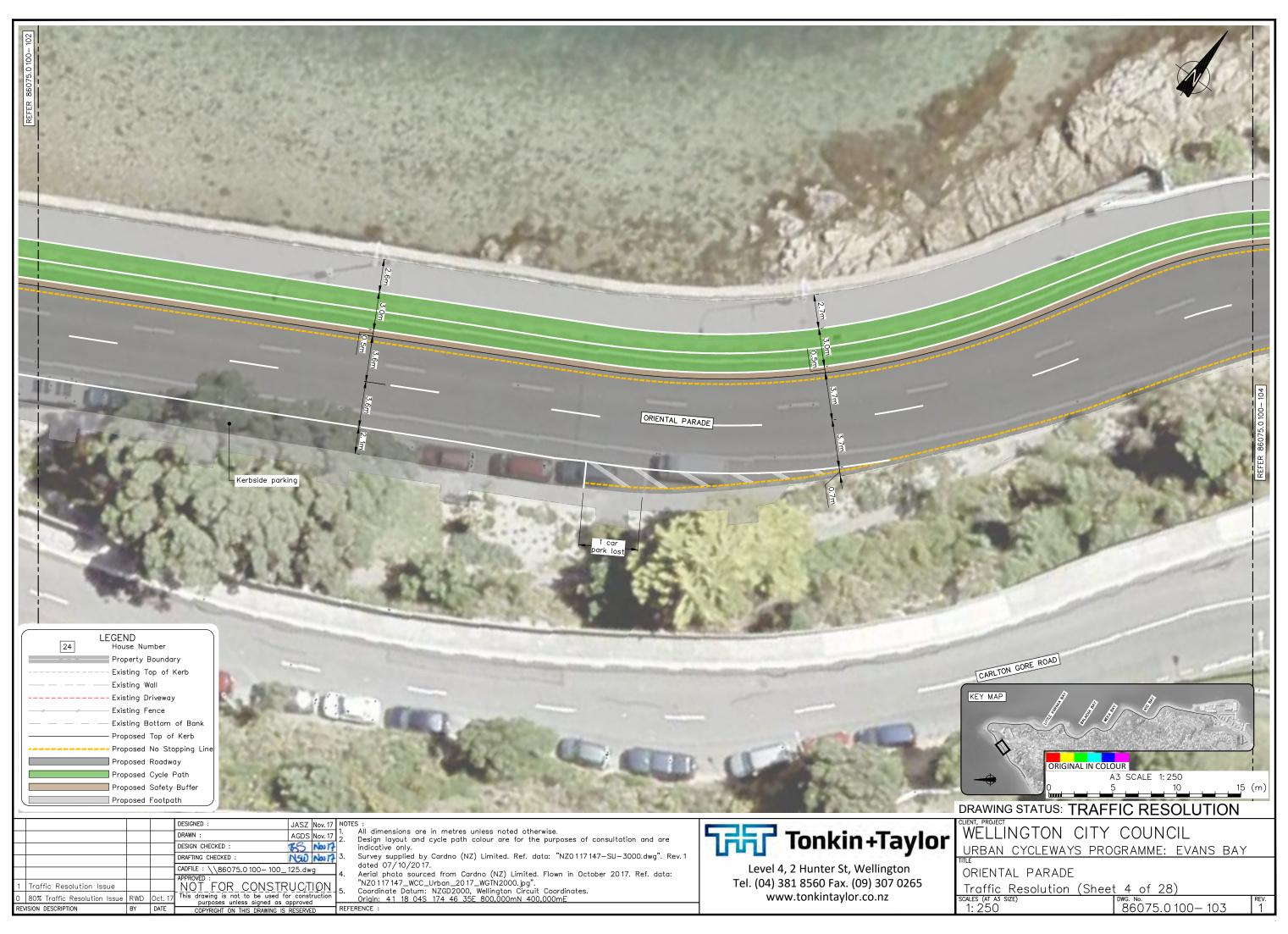
Absolutely Positively Wellington City Council Me Heke Ki Põneke

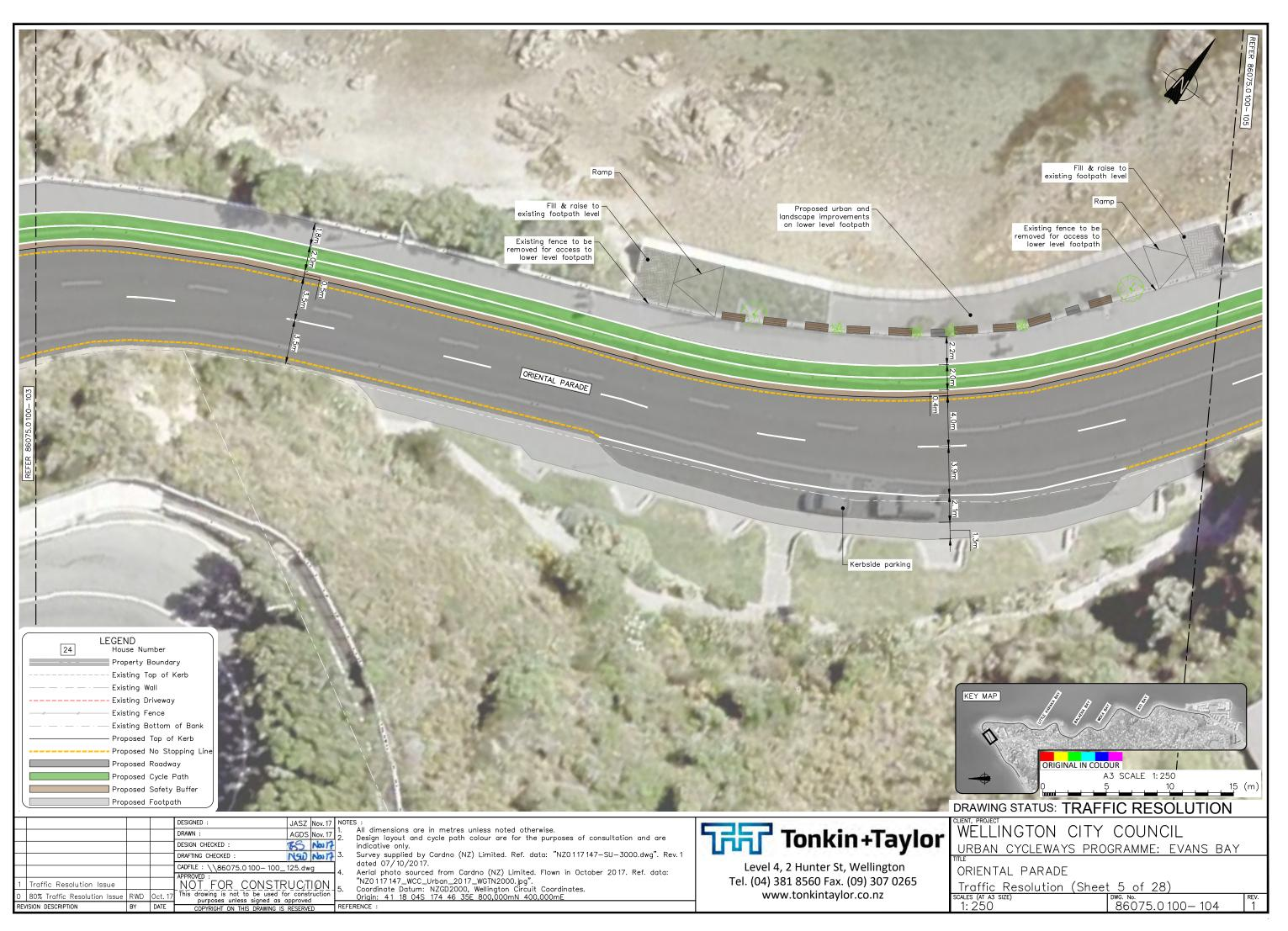
Appendix C: Traffic Resolution Plans










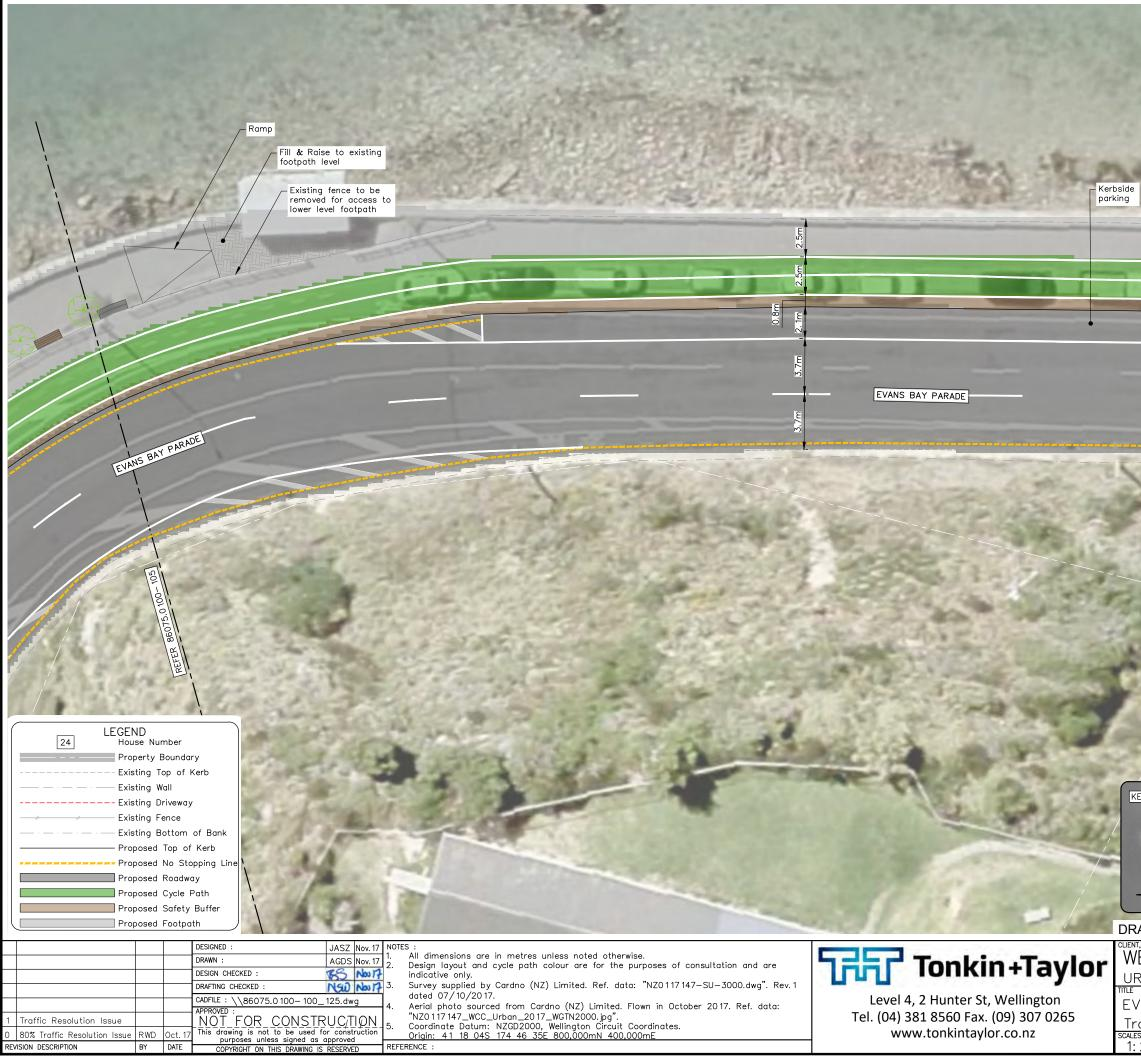








DRAWING STATUS: TRAFFIC RESOLUTION CLIENT, PROJECT WELLINGTON CITY COUNCIL URBAN CYCLEWAYS PROGRAMME: EVANS BAY

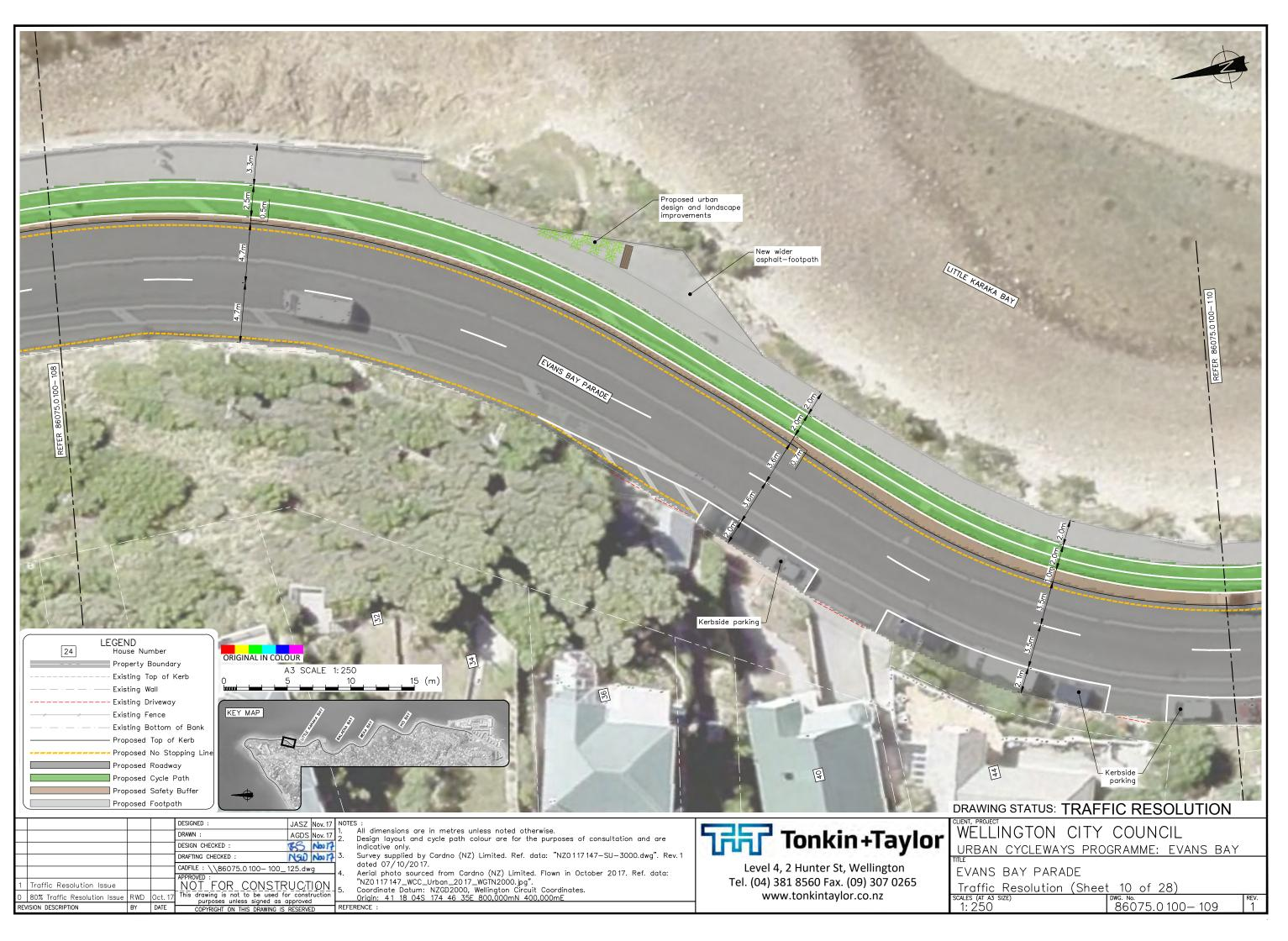
RIENTAL PARADE &	EVANS BAY PARADE
affic Resolution (Sh	eet 6 of 28)
ES (AT A3 SIZE)	DWG. No.
250	DWG. No. 86075.0100-105
200	

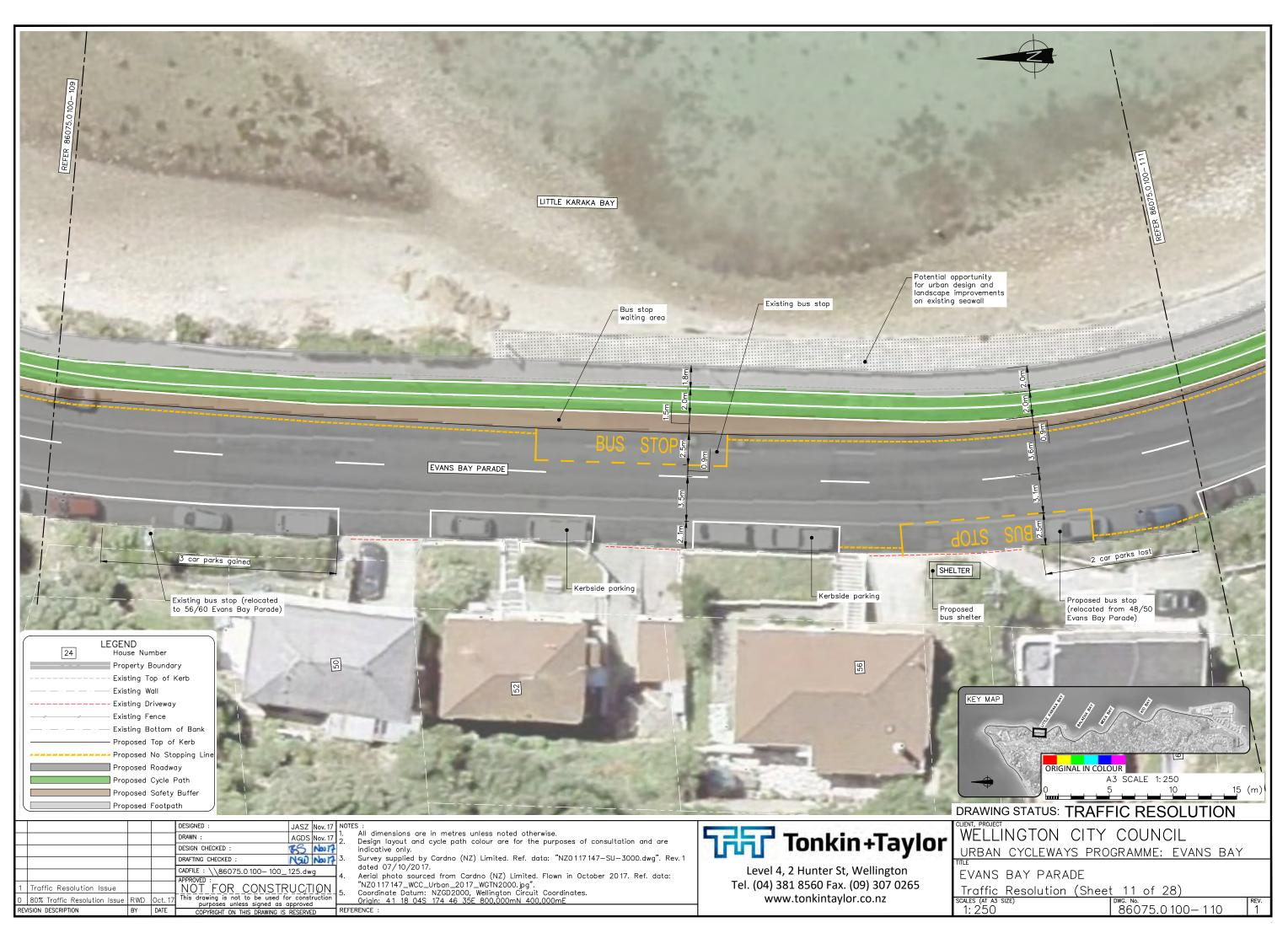


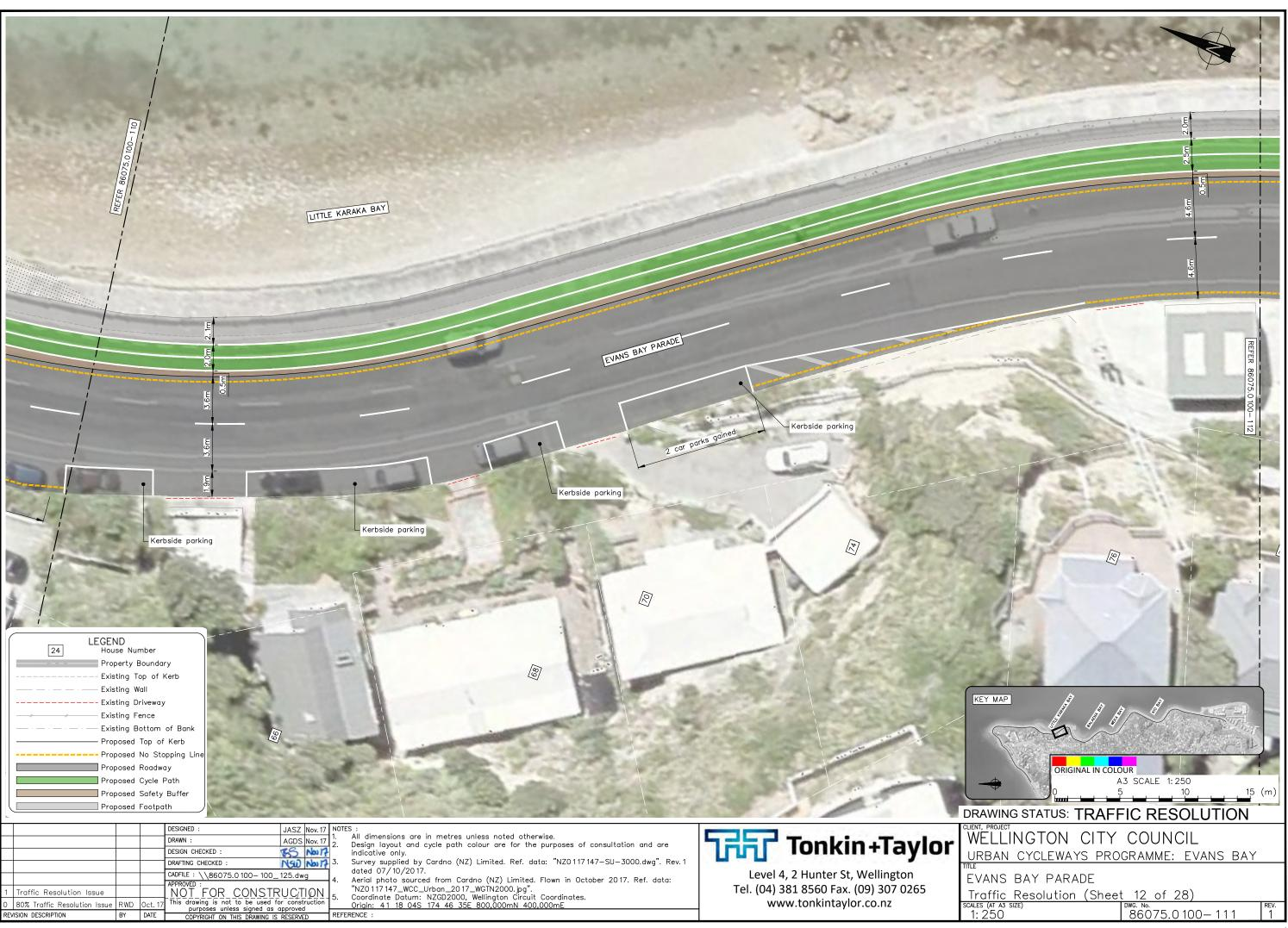
	REFER B6075.0 100-107
120-	Marine Marine
EY MAP classification of the second	UR
AWING STATUS: TRAFF PROJECT ELLINGTON CITY RBAN CYCLEWAYS PRO	COUNCIL
ANS BAY PARADE affic Resolution (Shee s (AT A3 SIZE) 250	



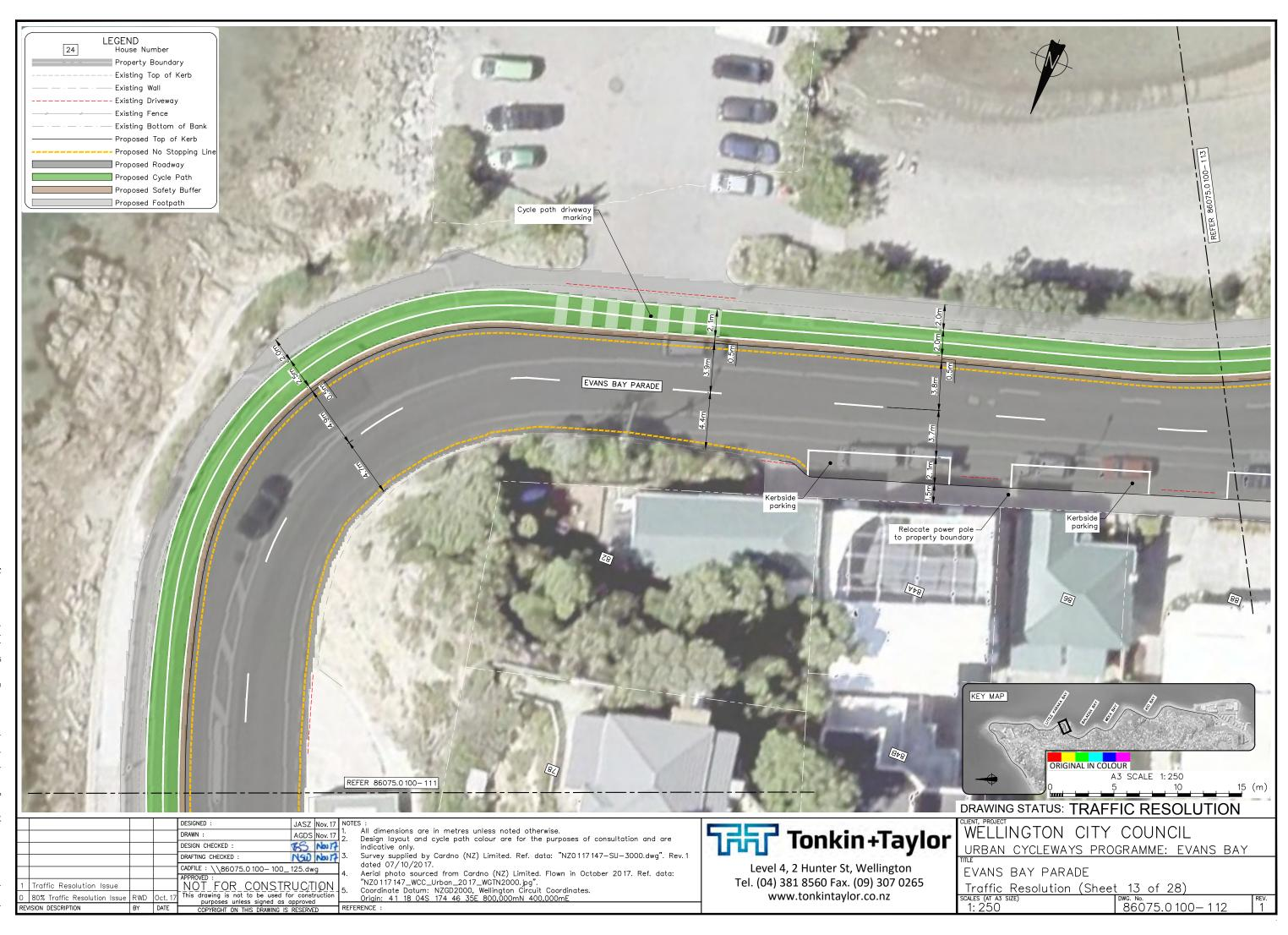


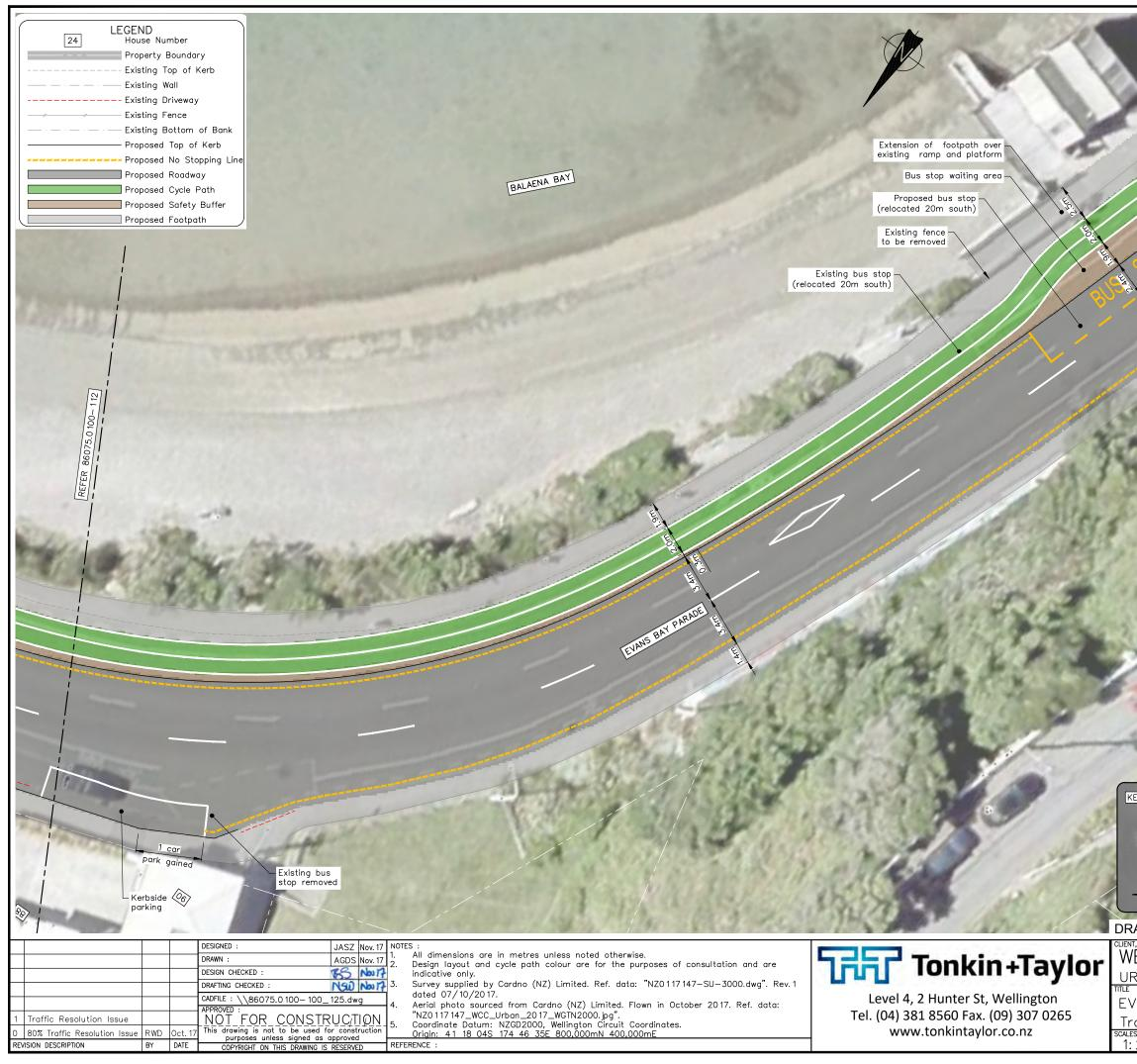




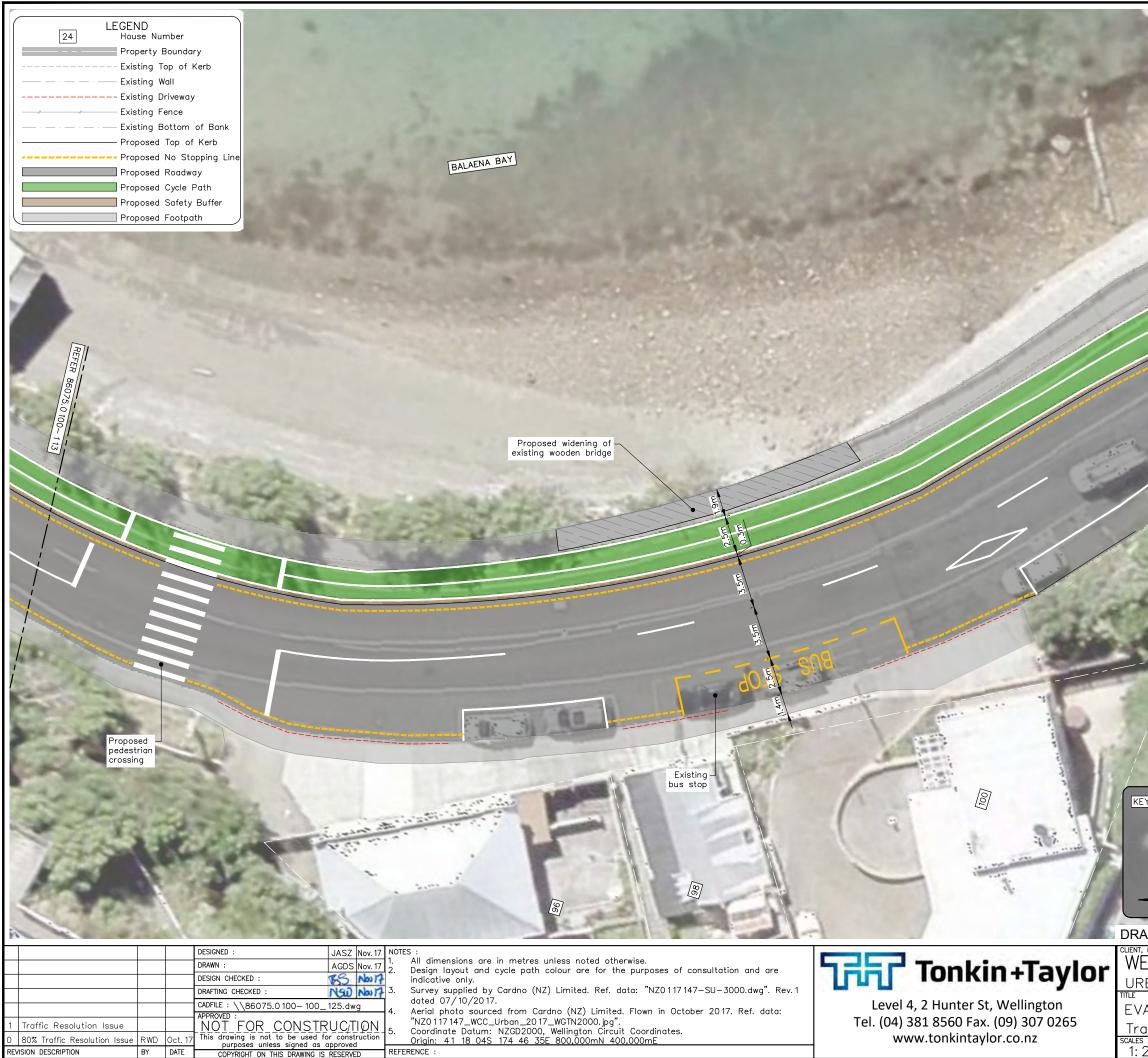


100_125.dwg, 111, 9/11/2017 4:05:02 PM, jasz





REFER 86075 0100-114
EY MAP
ORIGINAL IN COLOUR A3 SCALE 1: 250 0 5 10 15 (m)
AWING STATUS: TRAFFIC RESOLUTION
ELLINGTON CITY COUNCIL RBAN CYCLEWAYS PROGRAMME: EVANS BAY
'ANS BAY PARADE affic Resolution (Sheet 14 of 28) ^{S (AT A3 SIZE)} D ^{WG. №.} 250 86075.0100−113 1



80% Traffic Resolution Issue RWD Oct

BY DATE

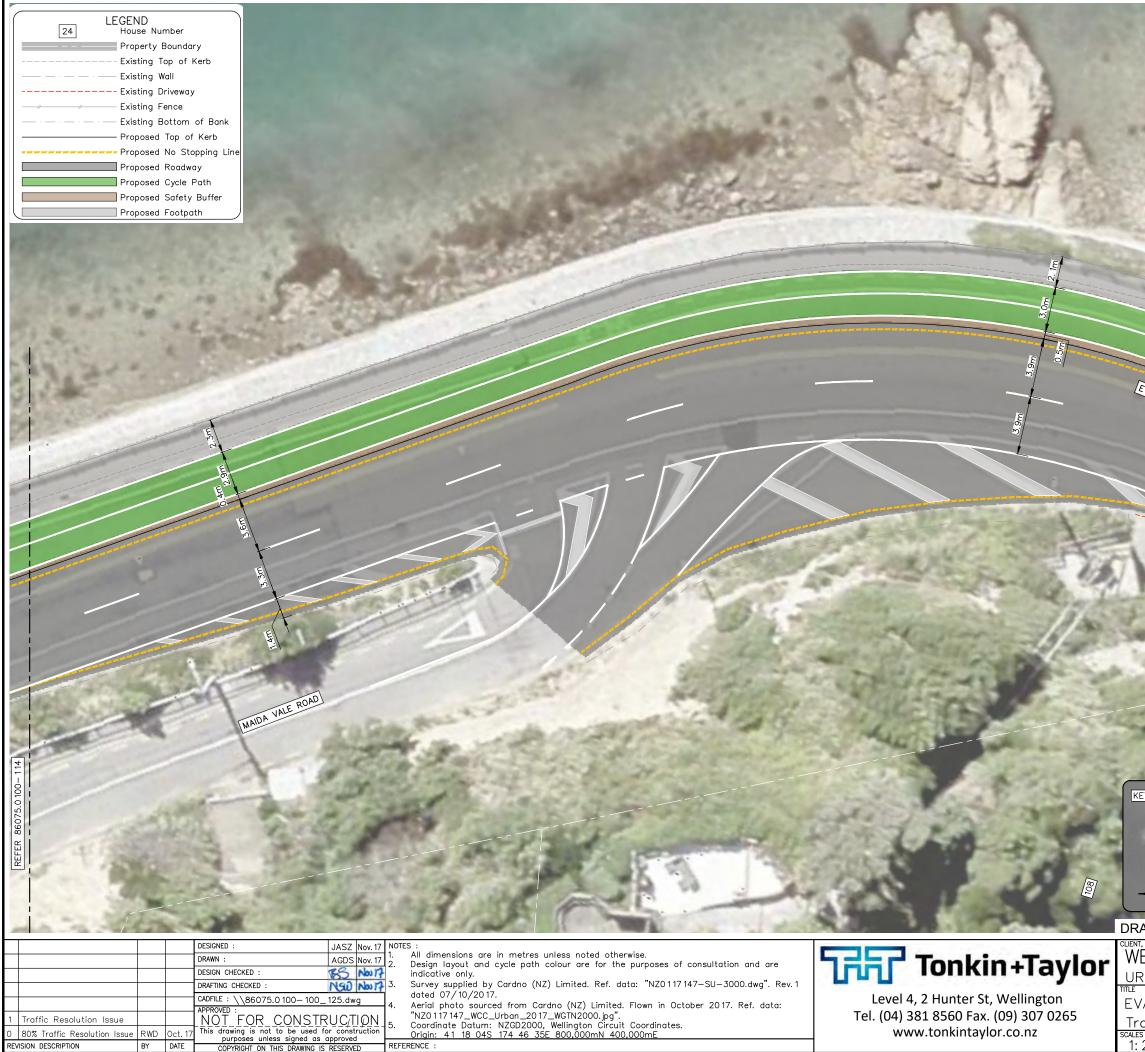
VISION DESCRIPTION

purposes unless signed as

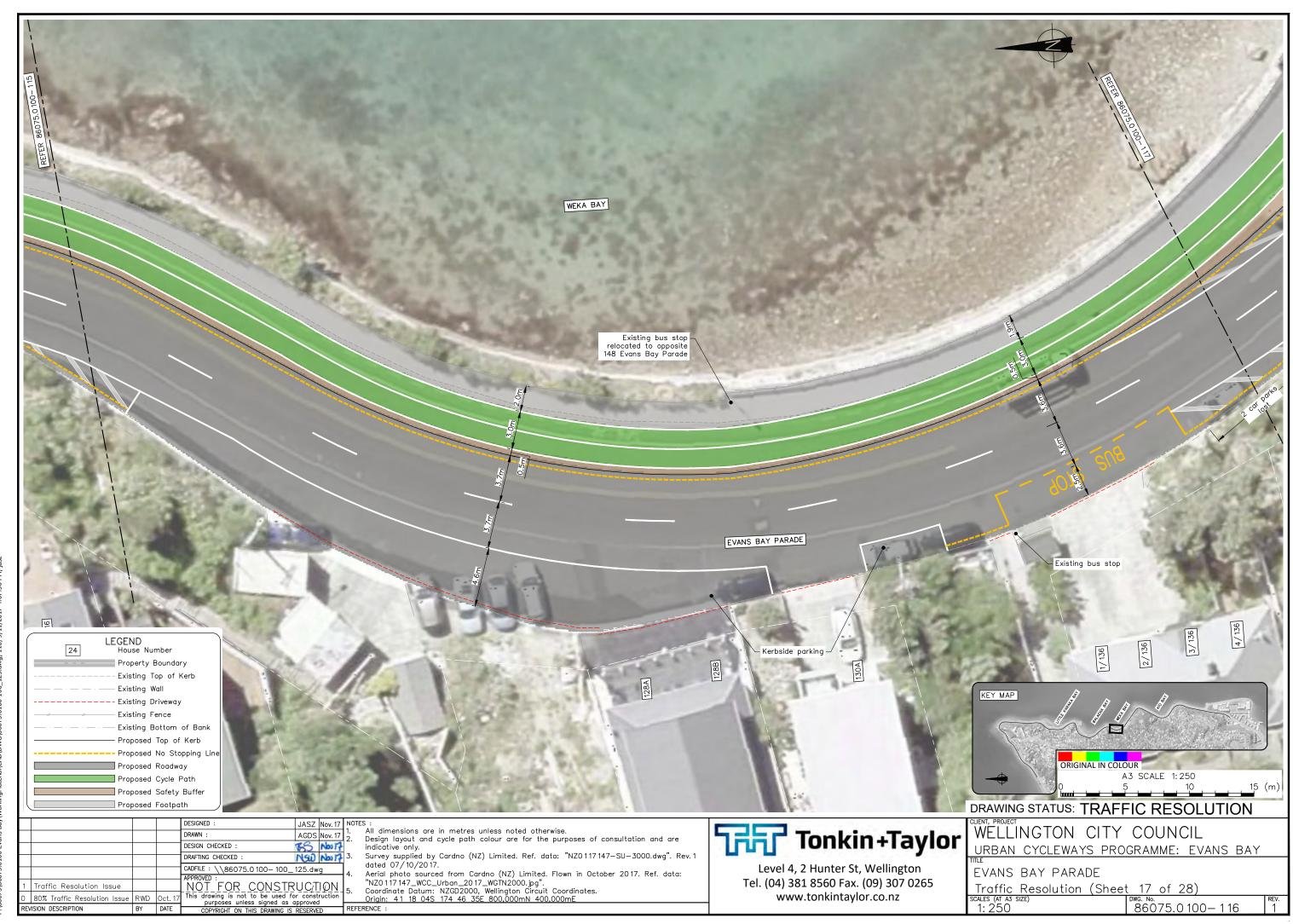
REFERENCE

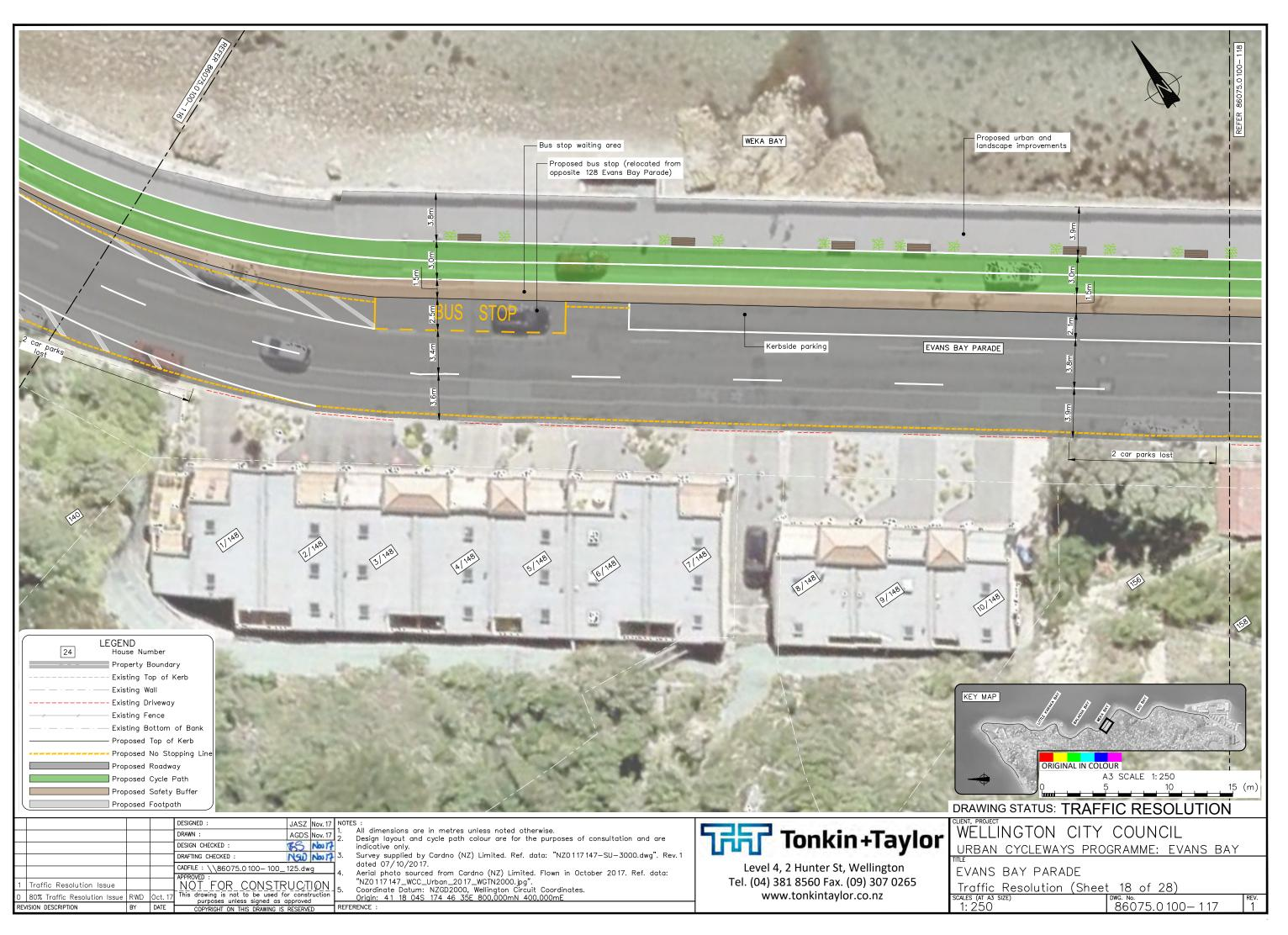
www.tonkintaylor.co.nz


100	
1130	
and the	
	E.
	E is E e
	E OI
EVANS BAY PARADE	E
	REFER 860
32 Bark	
9	1.615
MADOA VALE POOL	2
Rahm	1. 1. 1. 1.
	and and
EY MAP	the second se
	DUR A3 SCALE 1: 250 5 10 15 (m)
AWING STATUS: TRAF	FIC RESOLUTION
, project ELLINGTON CITY RBAN CYCLEWAYS PRO	COUNCIL gramme: evans bay
ANS BAY PARADE affic Resolution (Shee 5 (AT A3 SIZE) 250	t 15 of 28) DWG. No. REV.
250	86075.0100-114 1





TANS BAY PARADE
EY MAP
AWING STATUS: TRAFFIC RESOLUTION
ELLINGTON CITY COUNCIL RBAN CYCLEWAYS PROGRAMME: EVANS BAY
ANS BAY PARADE affic Resolution (Sheet 16 of 28) (AT A3 SIZE) 250 BWG. No. 86075.0100-115 1




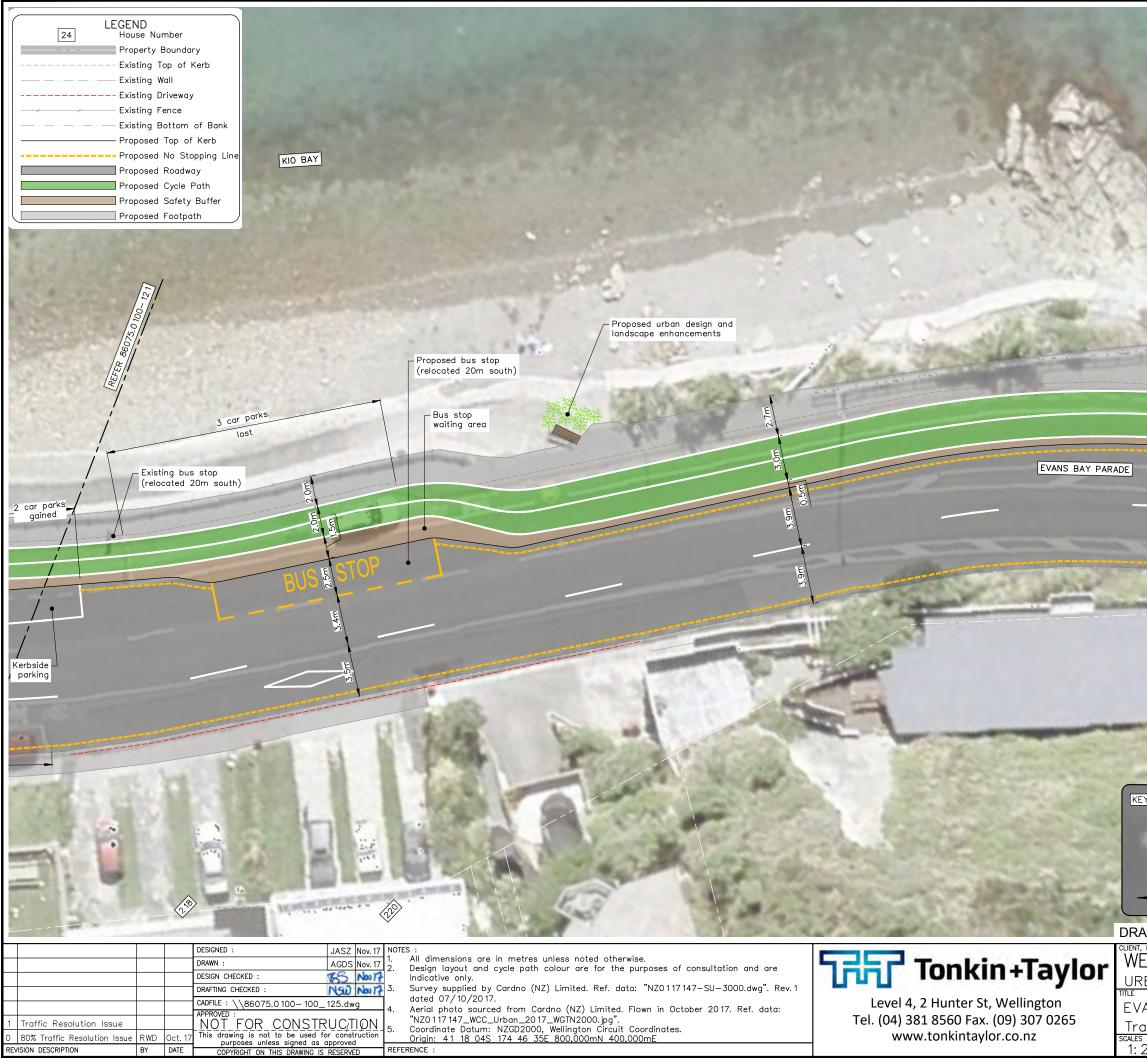




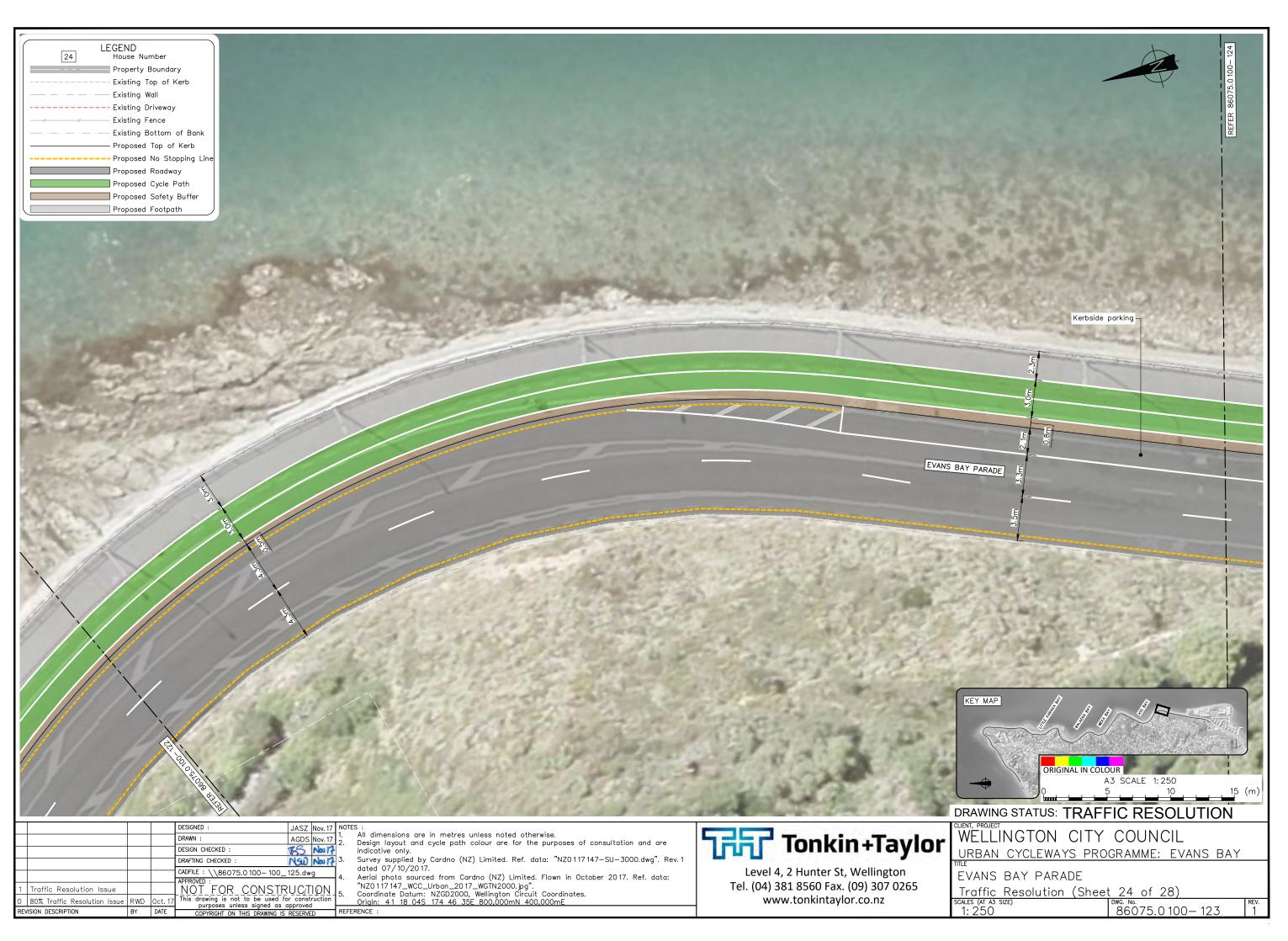


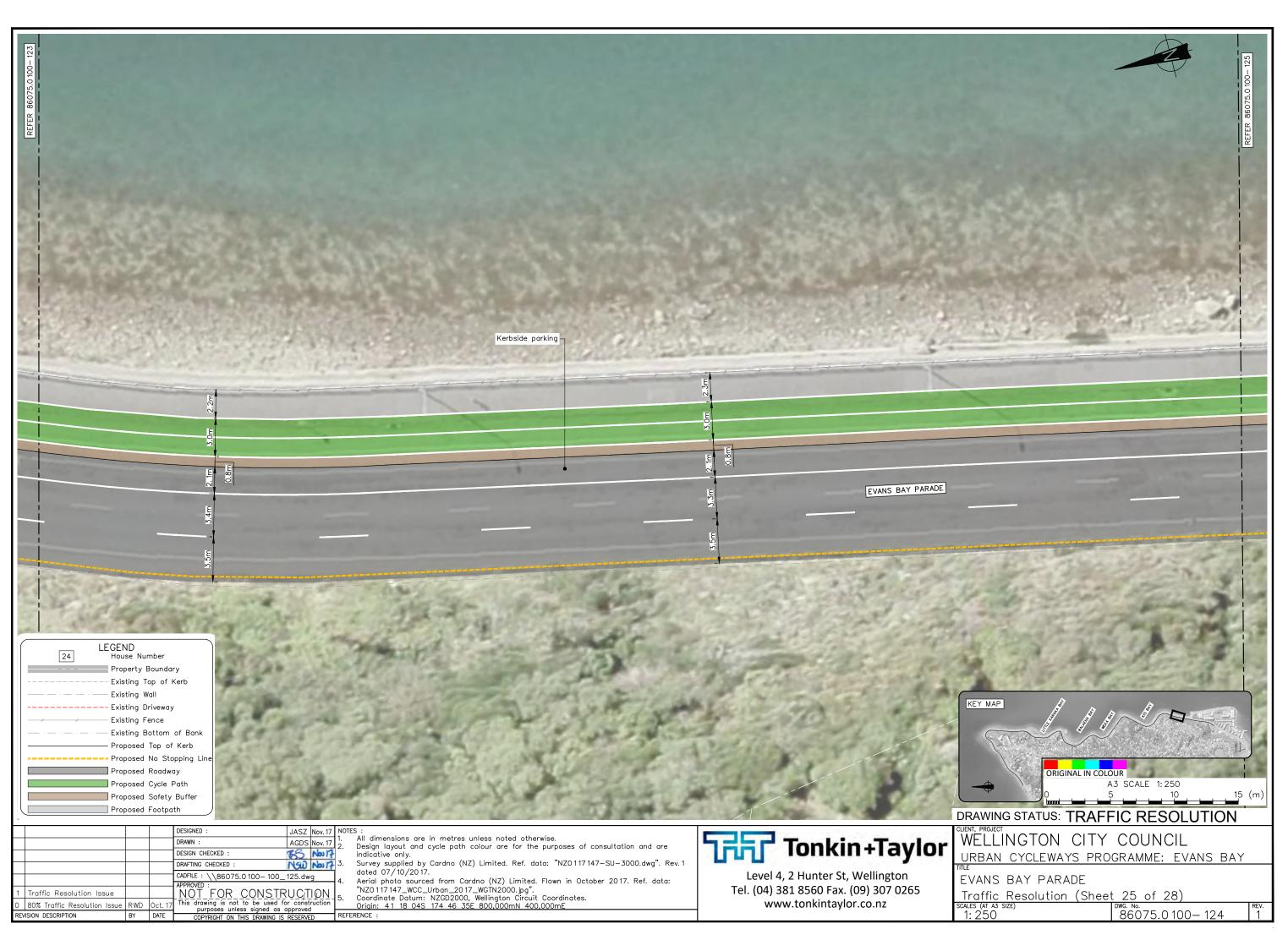


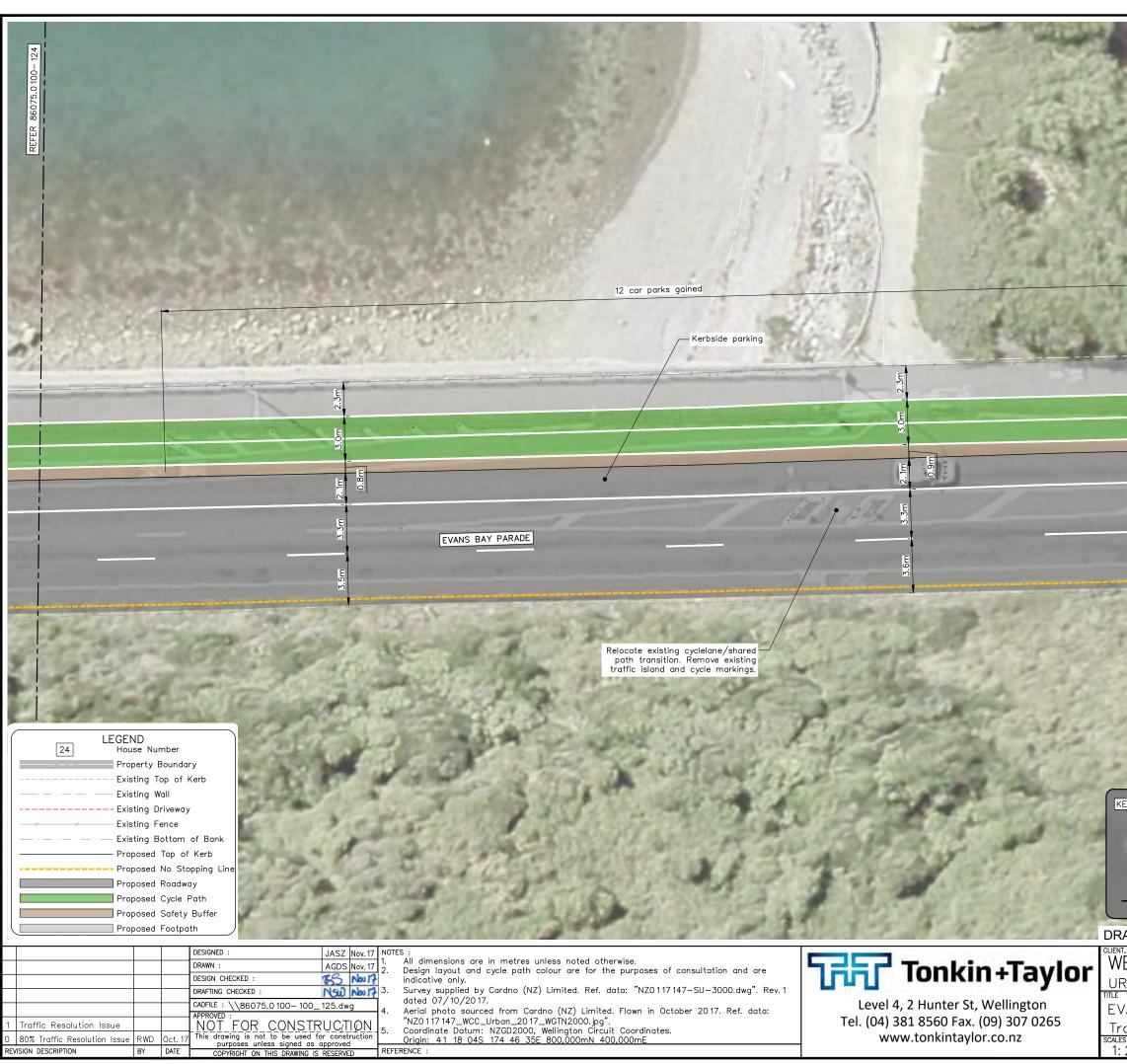




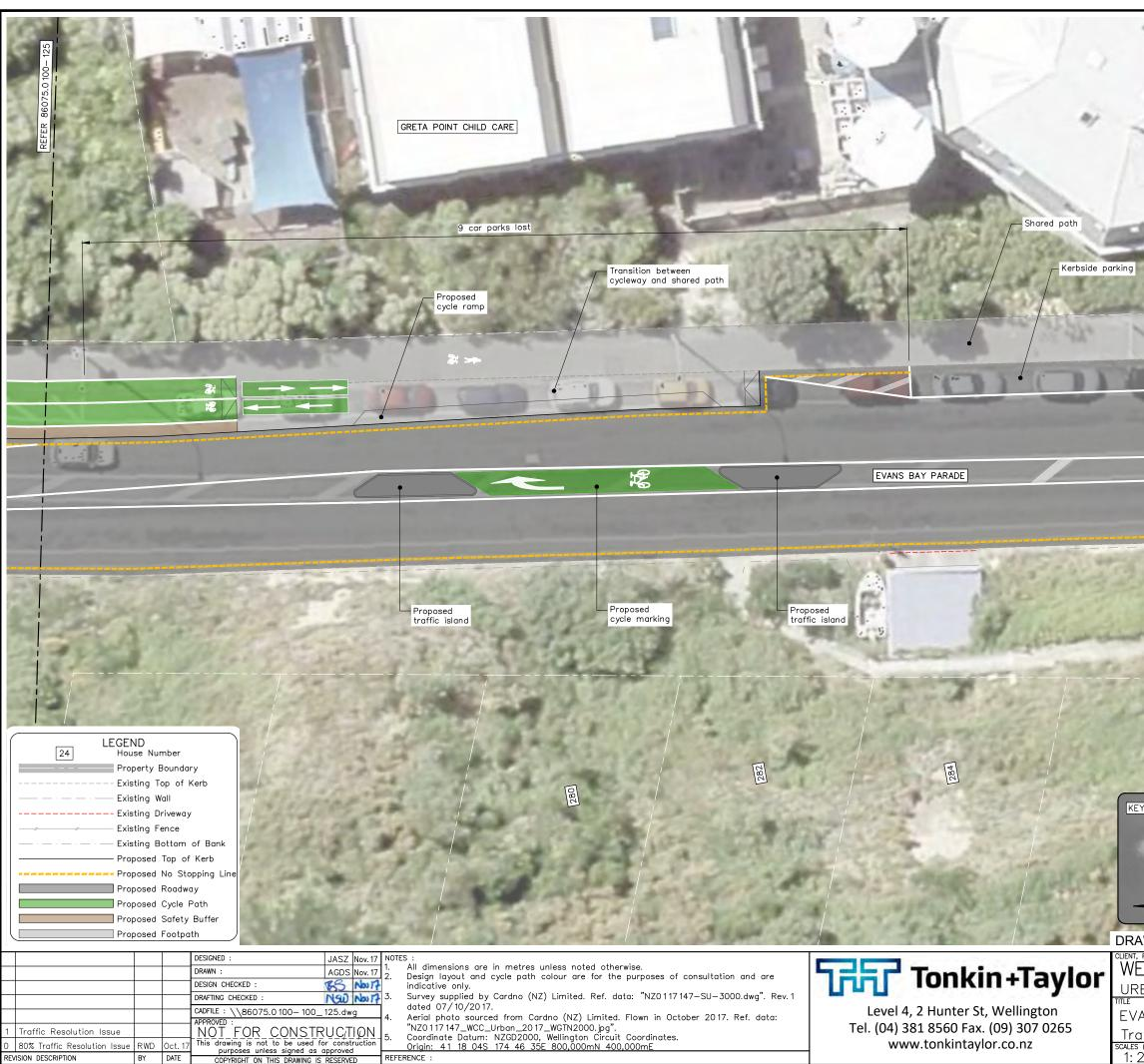
-	
	historial
	ALE FR 8075.0100-123
the ?	
Y MAP	
	UR
	FIC RESOLUTION
PROJECT ELLINGTON CITY BAN CYCLEWAYS PRO	COUNCIL
ANS BAY PARADE affic Resolution (Shee (AT A3 SIZE) 250	23 of 28) DWG. No. REV.
250	86075.0100-122 1







	REFER BG075.010-126	
AWING STATUS: TRAFF	DUR 33 SCALE 1: 250 5 10 15 FIC RESOLUTION COUNCIL	(m)
ANS BAY PARADE	<u>GRAMME: EVANS BAY</u> t 26 of 28)	
affic Resolution (Sheet s (AT A3 SIZE) 250	DWG. No. 86075.0100-125	rev. 1



	REFER BBO75,0100-102	
and the second	Bas Di You	3
S S MALL IN		
(.		
and the second		
at the state	and the second	1
and the second second	and the start	2
E Valle and	2121212	2
man fri	1222 1223	
Att St. T. Salar	Provent parts	*
	Care 1 State	,
St. Ster -		
()		0
and the second second	588	
Y MAP		3
Y MAP		1
		3
		P
	A3 SCALE 1: 250 5 10 15 (1	m)
AWING STATUS: TRAFF	FIC RESOLUTION	
ELLINGTON CITY	COUNCIL	
BAN CYCLEWAYS PRO		
ANS BAY PARADE		
affic Resolution (Shee GAT A3 SIZE) 250	t 27 of 28)	REV.
250	86075.0100-126	1

