WELLINGTON CITY COUNCIL THE PARADE, ISLAND BAY SAFETY IMPROVEMENTS **CONCEPT DESIGN ISSUE**

DRAWING	Re	v Title
GENERAL		
• 1016611.0000-001	2	DRAWING LIST AND LOCATION PLAN
PLANS		
• 1016611.0000-101	1	GENERAL ARRANGEMENT PLAN - SHEET 1 OF 18
• 1016611.0000-102	1	GENERAL ARRANGEMENT PLAN - SHEET 2 OF 18
• 1016611.0000-103	1	GENERAL ARRANGEMENT PLAN - SHEET 3 OF 18
• 1016611.0000-104	1	GENERAL ARRANGEMENT PLAN - SHEET 4 OF 18
• 1016611.0000-105	1	GENERAL ARRANGEMENT PLAN - SHEET 5 OF 18
• 1016611.0000-106	2	GENERAL ARRANGEMENT PLAN - SHEET 6 OF 18
• 1016611.0000-107	1	GENERAL ARRANGEMENT PLAN - SHEET 7 OF 18
• 1016611.0000-108	2	GENERAL ARRANGEMENT PLAN - SHEET 8 OF 18
• 1016611.0000-109	1	GENERAL ARRANGEMENT PLAN - SHEET 9 OF 18
• 1016611.0000-110	1	GENERAL ARRANGEMENT PLAN - SHEET 10 OF 18
• 1016611.0000-111	1	GENERAL ARRANGEMENT PLAN - SHEET 11 OF 18
• 1016611.0000-112	1	GENERAL ARRANGEMENT PLAN - SHEET 12 OF 18
• 1016611.0000-113	1	GENERAL ARRANGEMENT PLAN - SHEET 13 OF 18
• 1016611.0000-114	1	GENERAL ARRANGEMENT PLAN - SHEET 14 OF 18
• 1016611.0000-115	1	GENERAL ARRANGEMENT PLAN - SHEET 15 OF 18
• 1016611.0000-116	1	GENERAL ARRANGEMENT PLAN - SHEET 16 OF 18
• 1016611.0000-117	1	GENERAL ARRANGEMENT PLAN - SHEET 17 OF 18
• 1016611.0000-118	1	GENERAL ARRANGEMENT PLAN - SHEET 18 OF 18

REV

DESCRIPT



(km) ORIGINAL IN COLOUR DESIGN CHECKED CYAX 13.01.22 CONCEPT DESIGN DRAWING CHECKED THIS DRAWING IS NOT TO BE USED FOR CONSTRUCTION PURPOSES UNLESS SIGNED AS APPROVED FOR TRAFFIC RESOLUTION LIWA JASZ 17.12.21 NOT FOR CONSTRUCTION 2 FOR TRAFFIC RESOLUTION - UPDATED LIWA JASZ 13.01.22

CAD

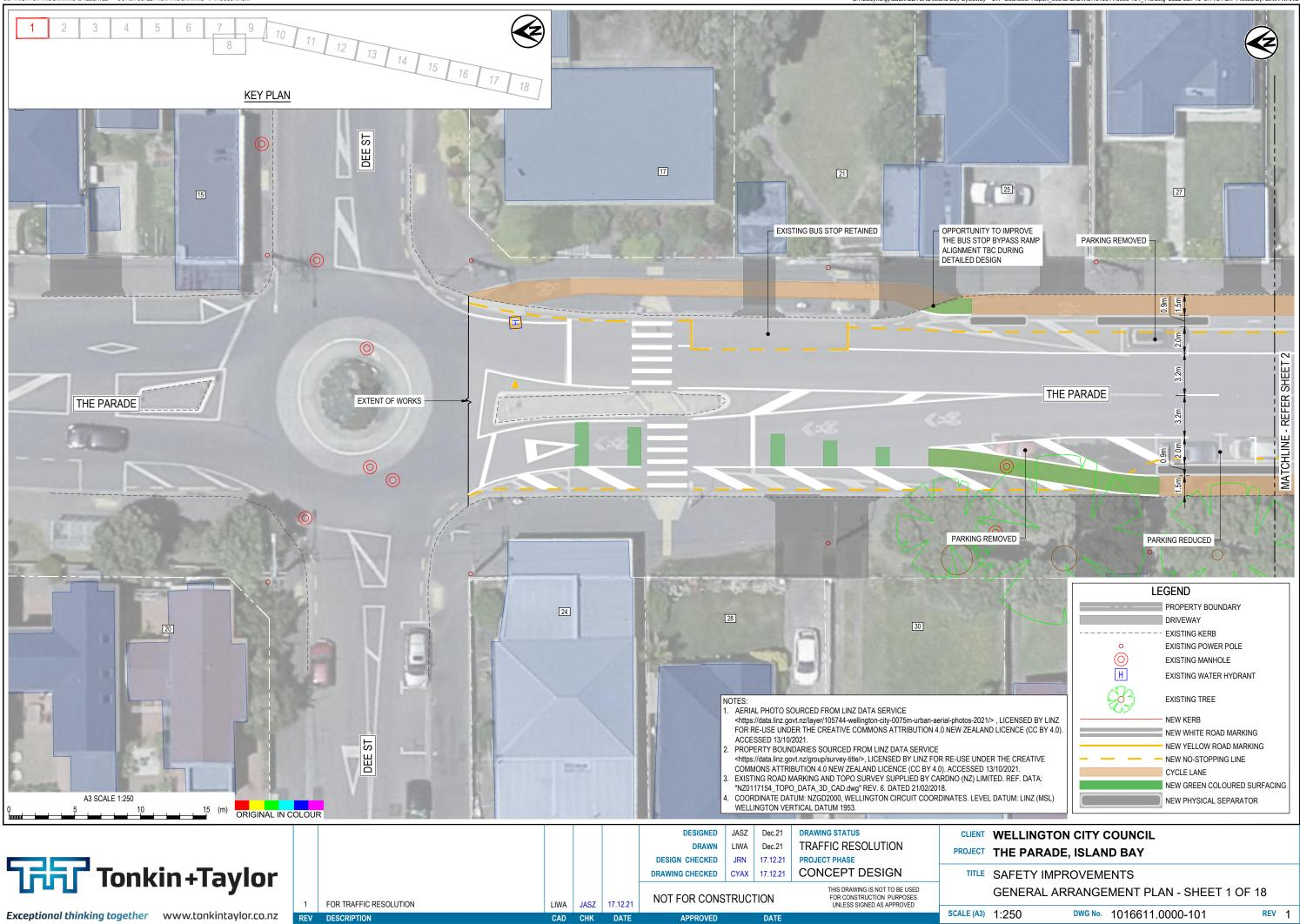
• Denotes drawing this issue: 13/01/2022



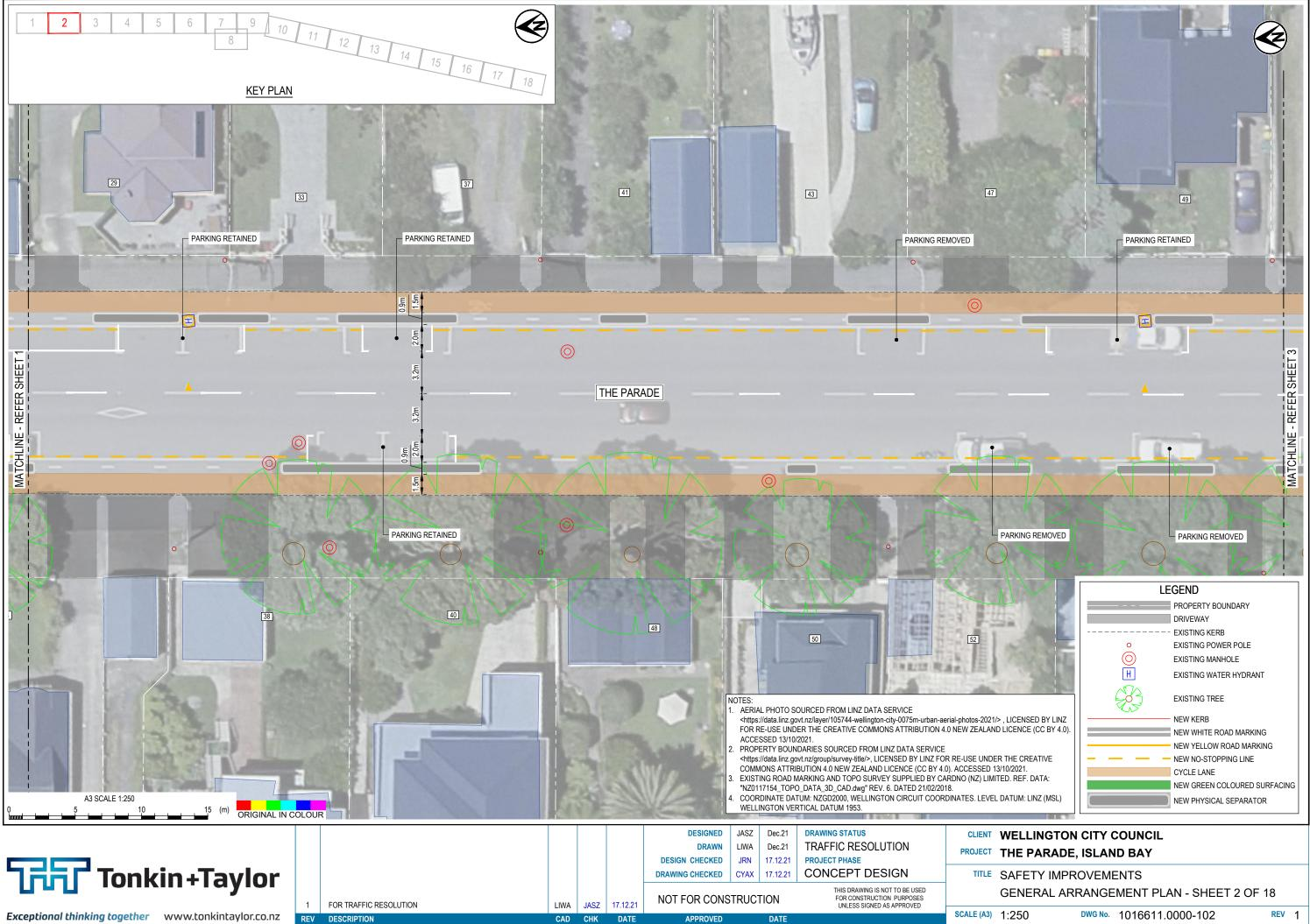


DRAWING LIST AND LOCATION PLAN

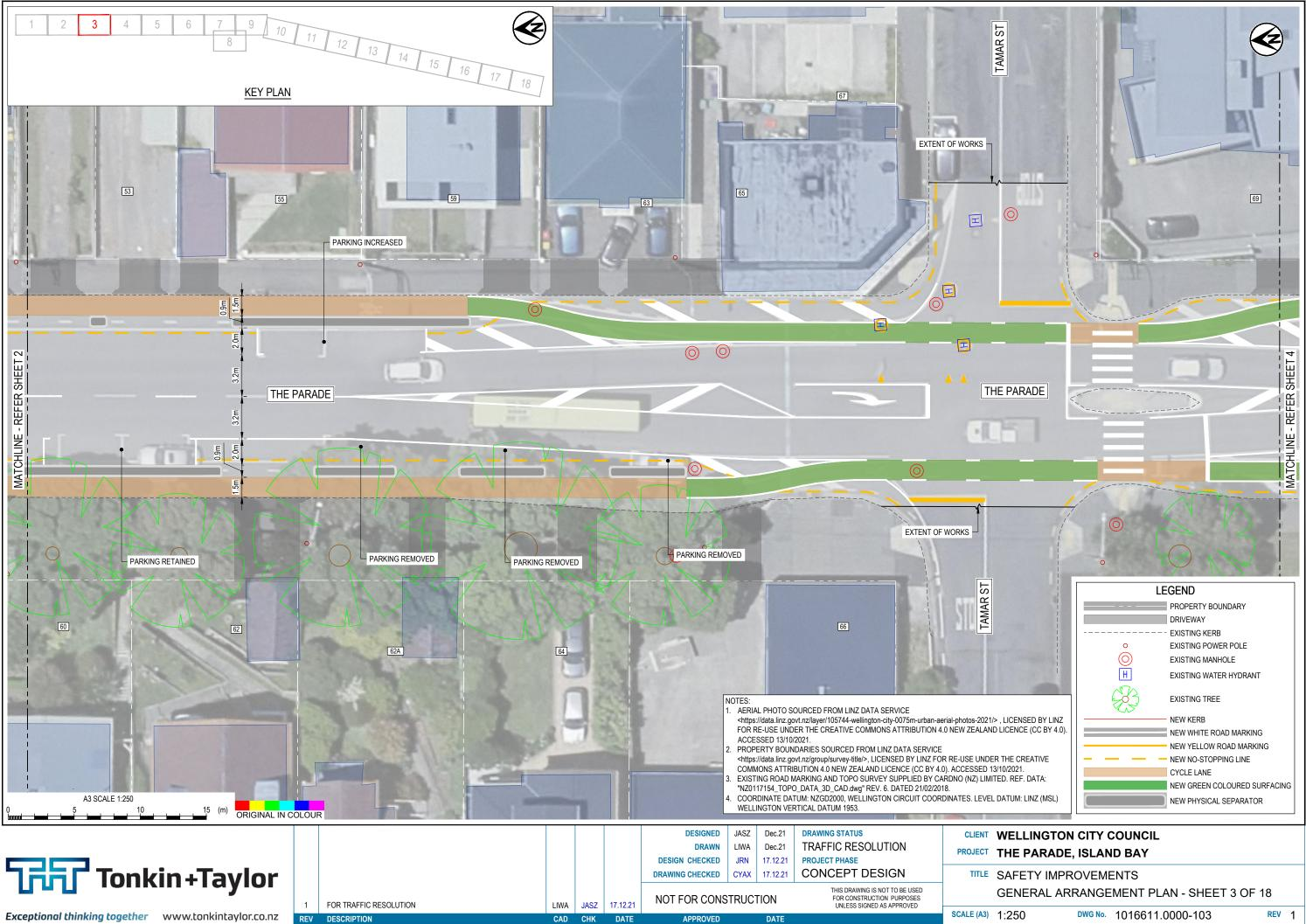
SCALE (A3) 1:25000 DWG No. 1016611.0000-001 REV 2

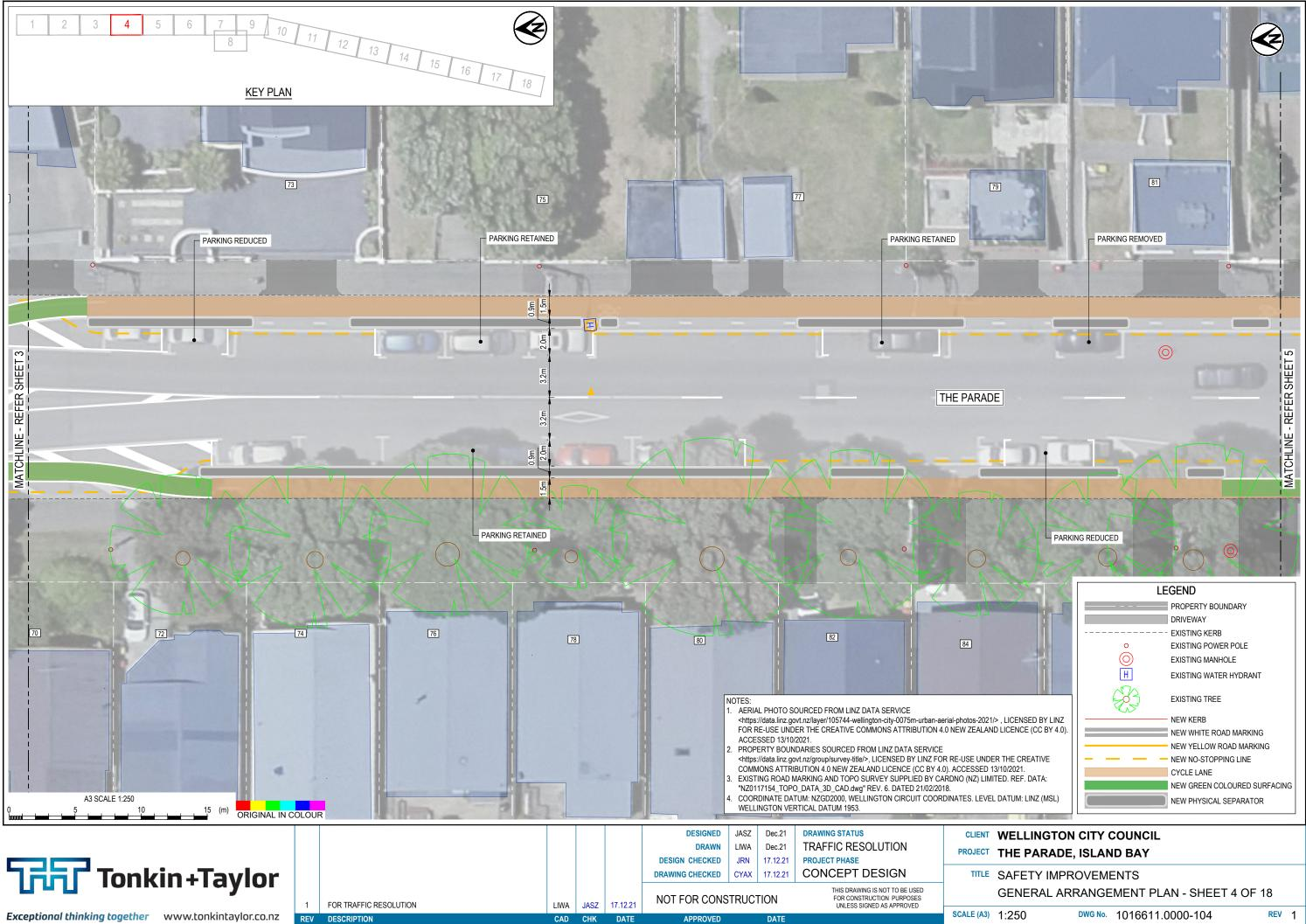


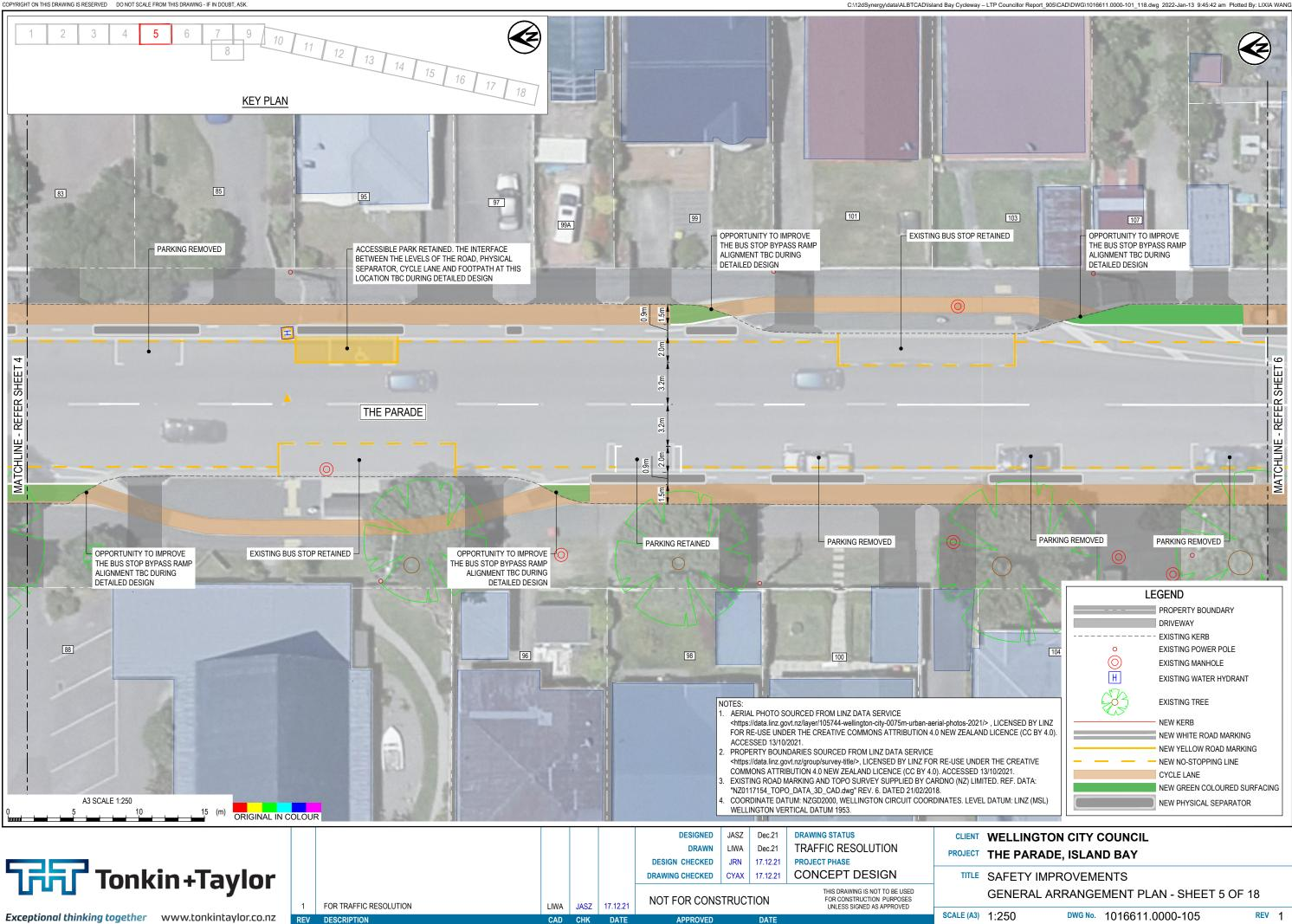
C:\12dSynergy\data\ALBTCAD\Island Bay Cycleway - LTP Councillor Report 905\CAD\DWG\1016611.0000-101_118.dwg 2022-Jan-13_9:44:34 am Plotted By: LIXIA WANG



C:\12dSynergy\data\ALBTCAD\\sland Bay Cycleway - LTP Councillor Report 905\CAD\DWG\1016611.0000-101_118.dwg 2022-Jan-13 9:44:58 am Plotted By: LIXIA WANG



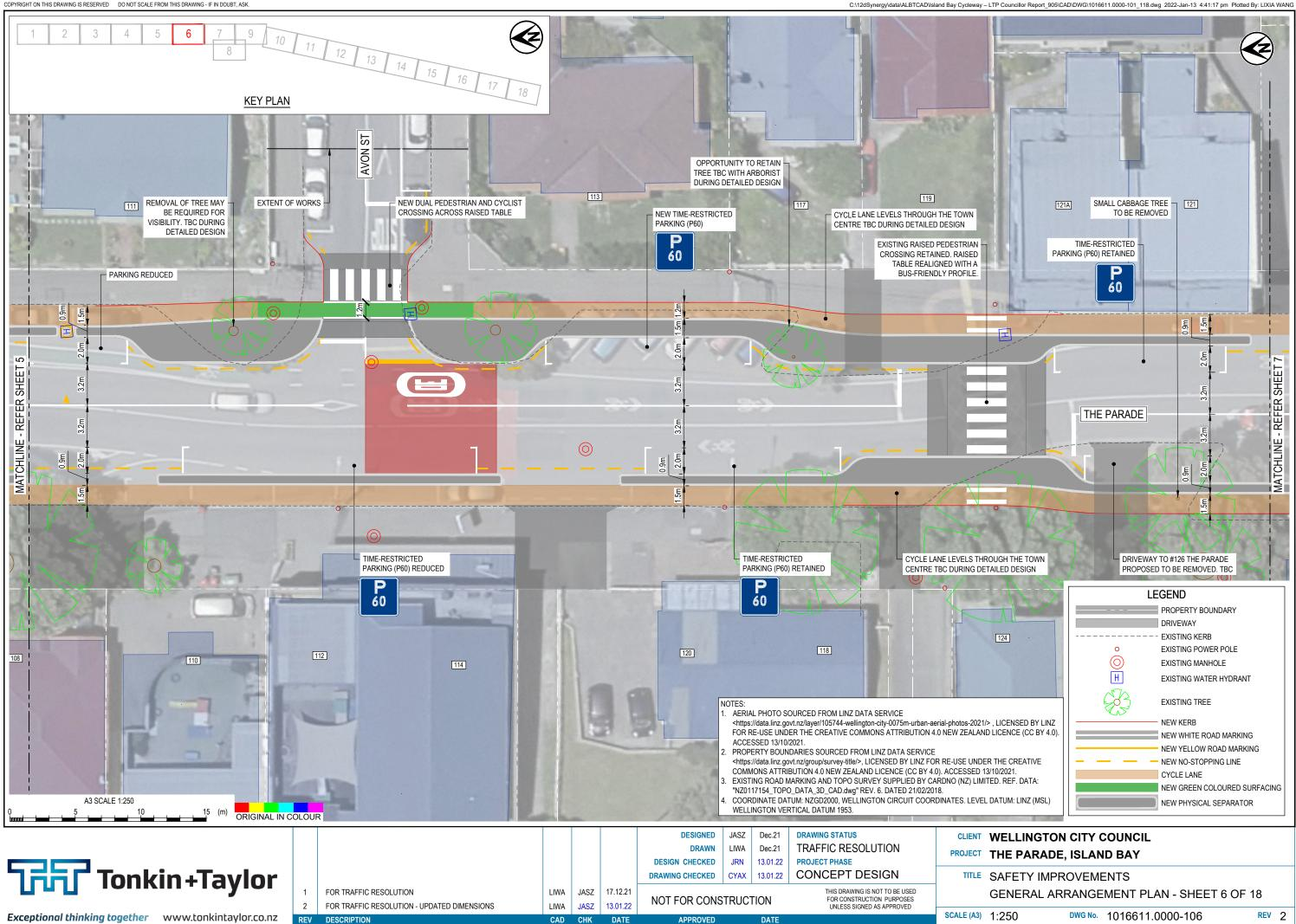




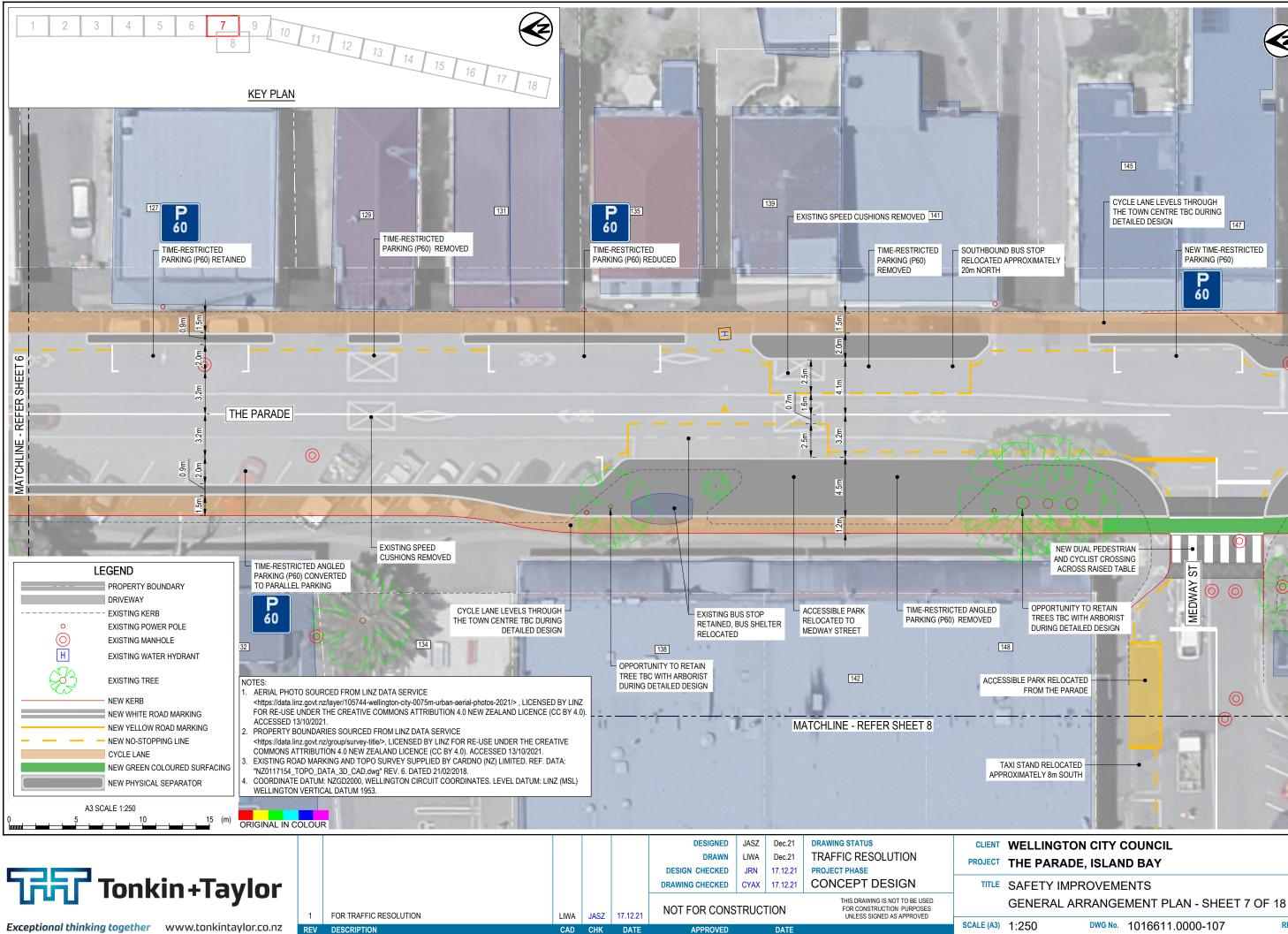
Exceptional thinking together www.tonkintaylor.co.nz

REV DESCRIPTION

CAD



C·\12dSv

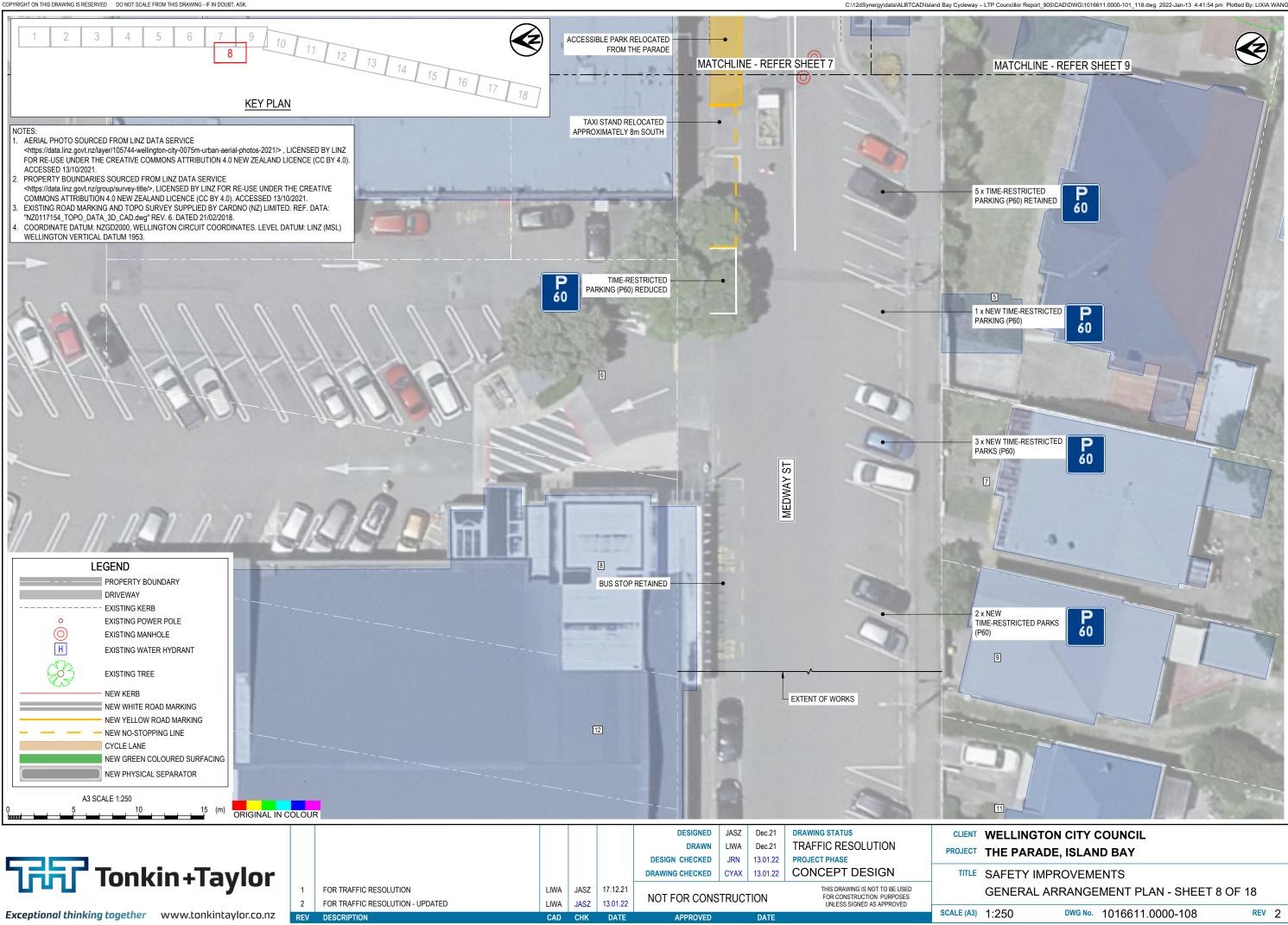


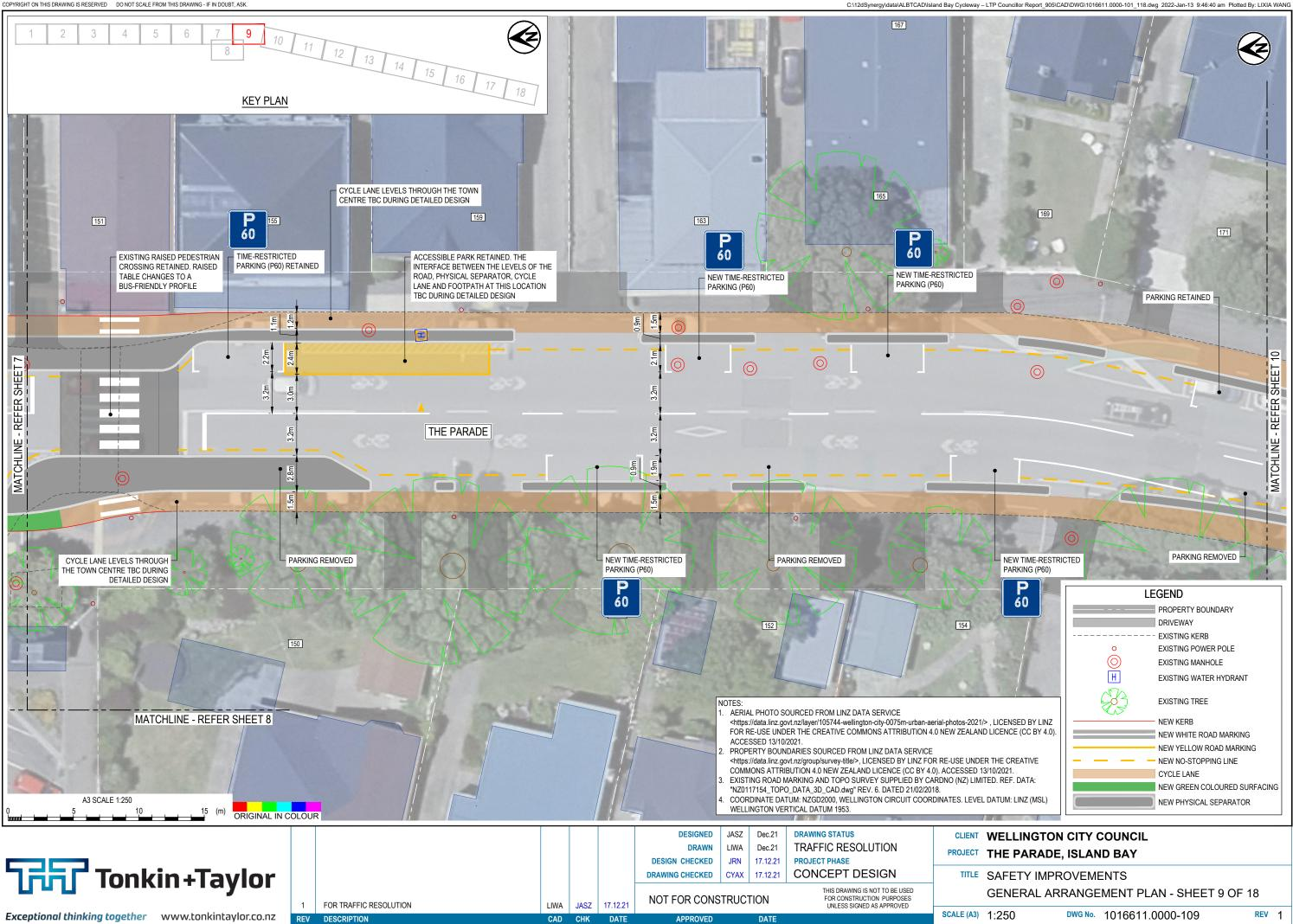
145 CYCLE LANE LEVELS THROUGH THE TOWN CENTRE TBC DURING DETAILED DESIGN 147 NEW TIME-RESTRICTED PARKING (P60) RELOCATED APPROXIMATELY P 60 REFER SHEET 9 MATCHLINE -NEW DUAL PEDESTRIAN AND CYCLIST CROSSING ACROSS RAISED TABLE ភ MEDWAY 0) OPPORTUNITY TO RETAIN TREES TBC WITH ARBORIST DURING DETAILED DESIGN 100 ACCESSIBLE PARK RELOCATED FROM THE PARADE 10. TAXI STAND RELOCATED APPROXIMATELY 8m SOUTH ×. **CLIENT WELLINGTON CITY COUNCIL** PROJECT THE PARADE, ISLAND BAY **TITLE SAFETY IMPROVEMENTS**

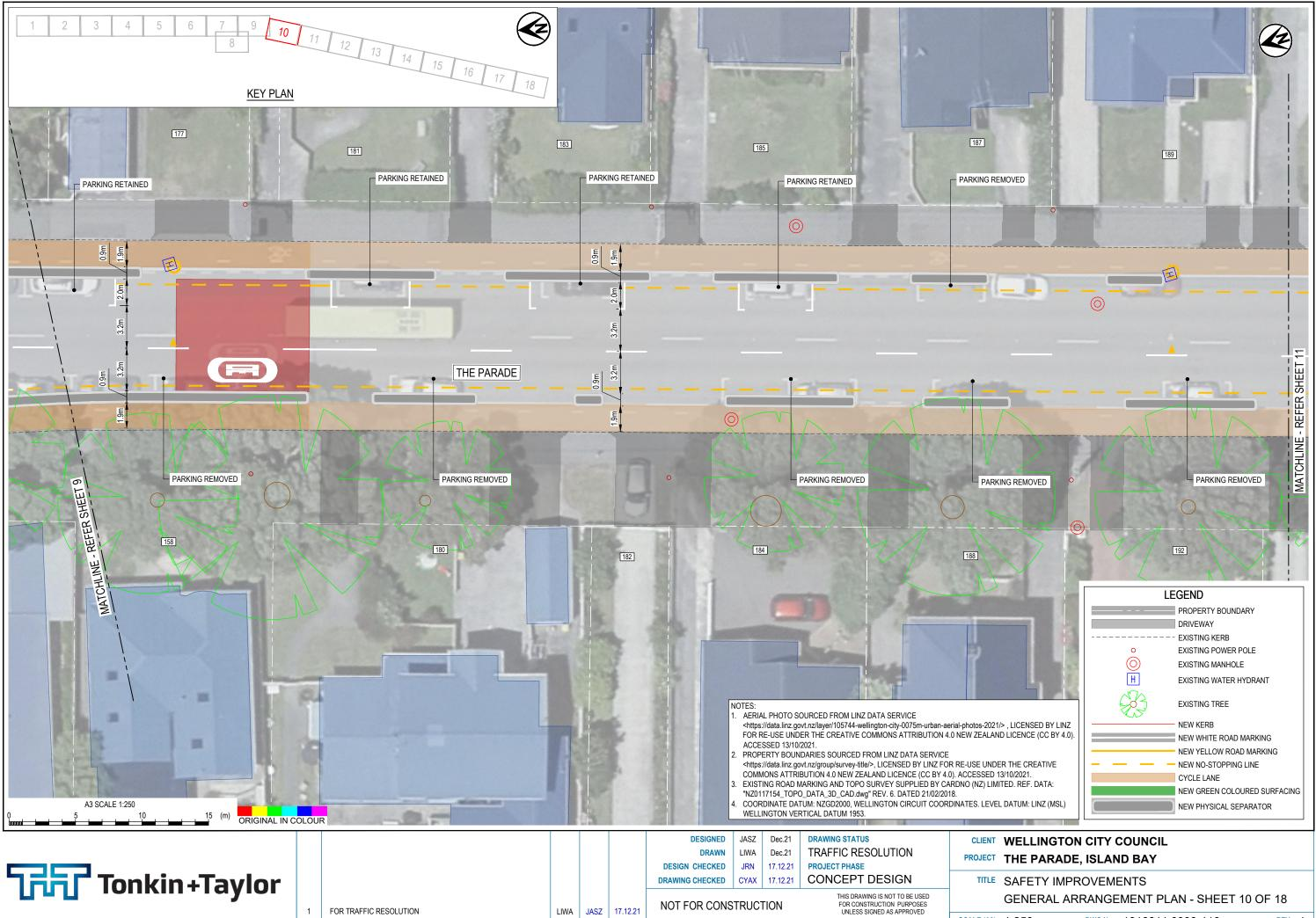
DWG No. 1016611.0000-107

REV 1

C:\12dSynergy\data\ALBTCAD\Island Bay Cycleway - LTP Councillor Report 905\CAD\DWG\1016611.0000-101_118.dwg 2022-Jan-13_9:46:12 am Plotted By: LIXIA WANG







NOT FOR CONSTRUCTION

C:\12dSvn

LIWA CAD JASZ 17.12.21

СНК

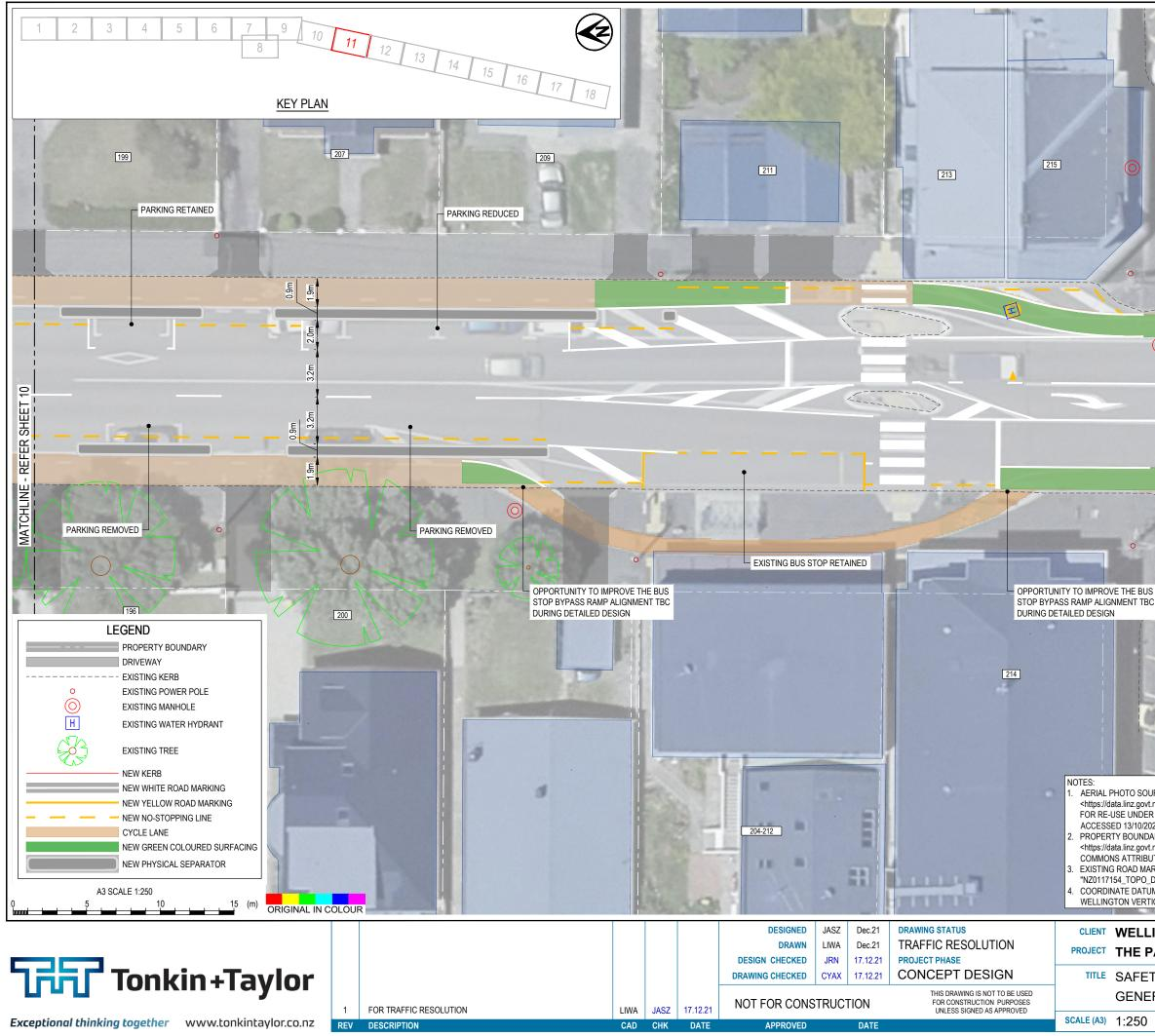
FOR TRAFFIC RESOLUTION

REV DESCRIPTION

SCALE (A3) 1:250

GENERAL ARRANGEMENT PLAN - SHEET 10 OF 18

ergy\data\ALBTCAD\\sland Bay Cycleway - LTP Councillor Report_905\CAD\DWG\1016611.0000-101_118.dwg_2022-Jan-13_9:46:55 am Plotted By: LIXIA WANC



GENERAL ARRANGEMENT PLAN - SHEET 11 OF 18

TITLE SAFETY IMPROVEMENTS

PROJECT THE PARADE, ISLAND BAY

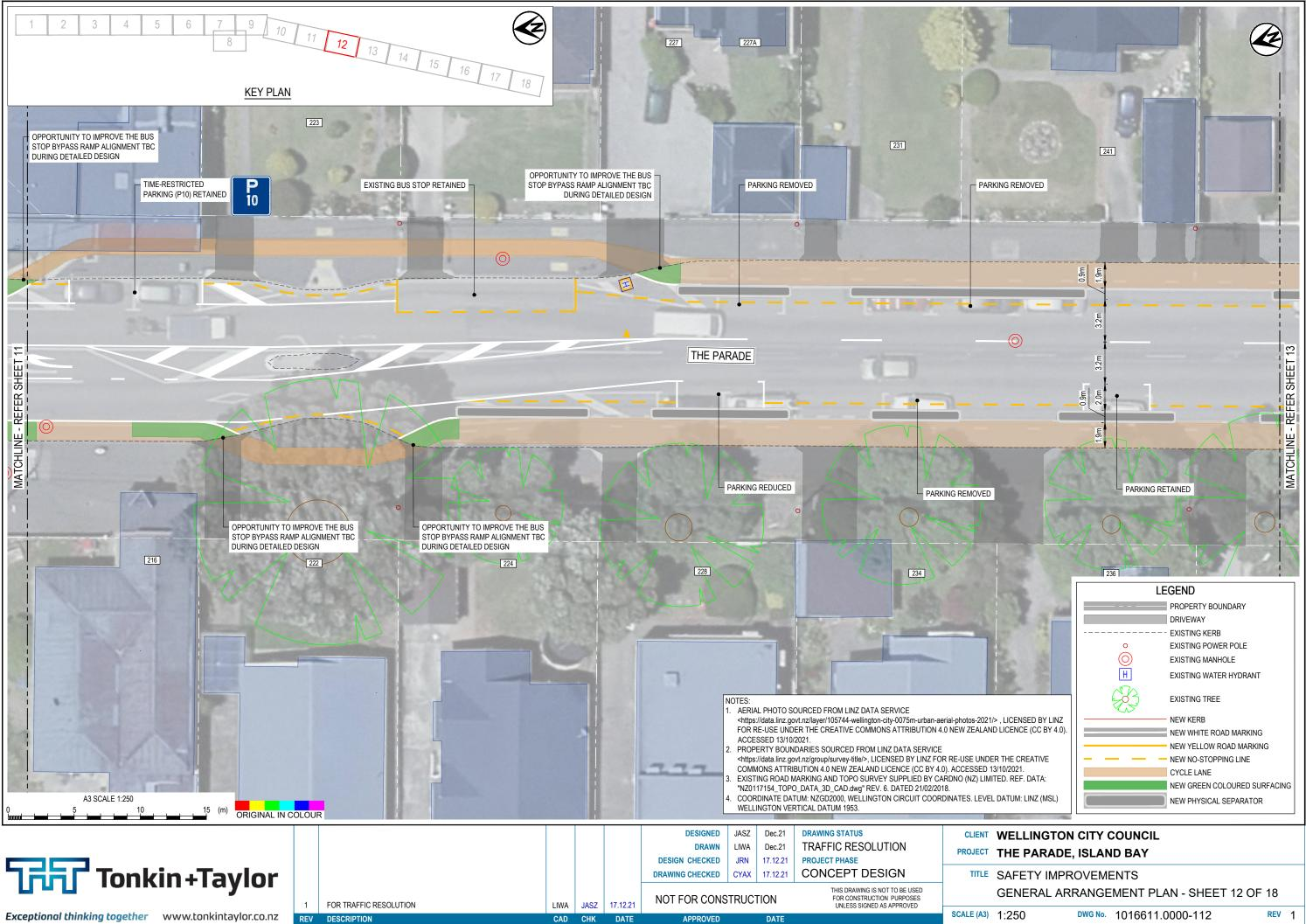
EXTENT OF WORKS \bigcirc 4 THE PARADE MATCHLINE - REFER SHEET E ST EXTENT OF WORKS MERSEY AERIAL PHOTO SOURCED FROM LINZ DATA SERVICE <https://data.linz.govt.nz/layer/105744-wellington-city-0075m-urban-aerial-photos-2021/>, LICENSED BY LINZ FOR RE-USE UNDER THE CREATIVE COMMONS ATTRIBUTION 4.0 NEW ZEALAND LICENCE (CC BY 4.0). ACCESSED 13/10/2021 PROPERTY BOUNDARIES SOURCED FROM LINZ DATA SERVICE <https://data.linz.govt.nz/group/survey-title/>, LICENSED BY LINZ FOR RE-USE UNDER THE CREATIVE COMMONS ATTRIBUTION 4.0 NEW ZEALAND LICENCE (CC BY 4.0). ACCESSED 13/10/2021. EXISTING ROAD MARKING AND TOPO SURVEY SUPPLIED BY CARDNO (NZ) LIMITED. REF. DATA: "NZ0117154_TOPO_DATA_3D_CAD.dwg" REV. 6. DATED 21/02/2018. COORDINATE DATUM: NZGD2000, WELLINGTON CIRCUIT COORDINATES. LEVEL DATUM: LINZ (MSL) WELLINGTON VERTICAL DATUM 1953. **CLIENT WELLINGTON CITY COUNCIL**

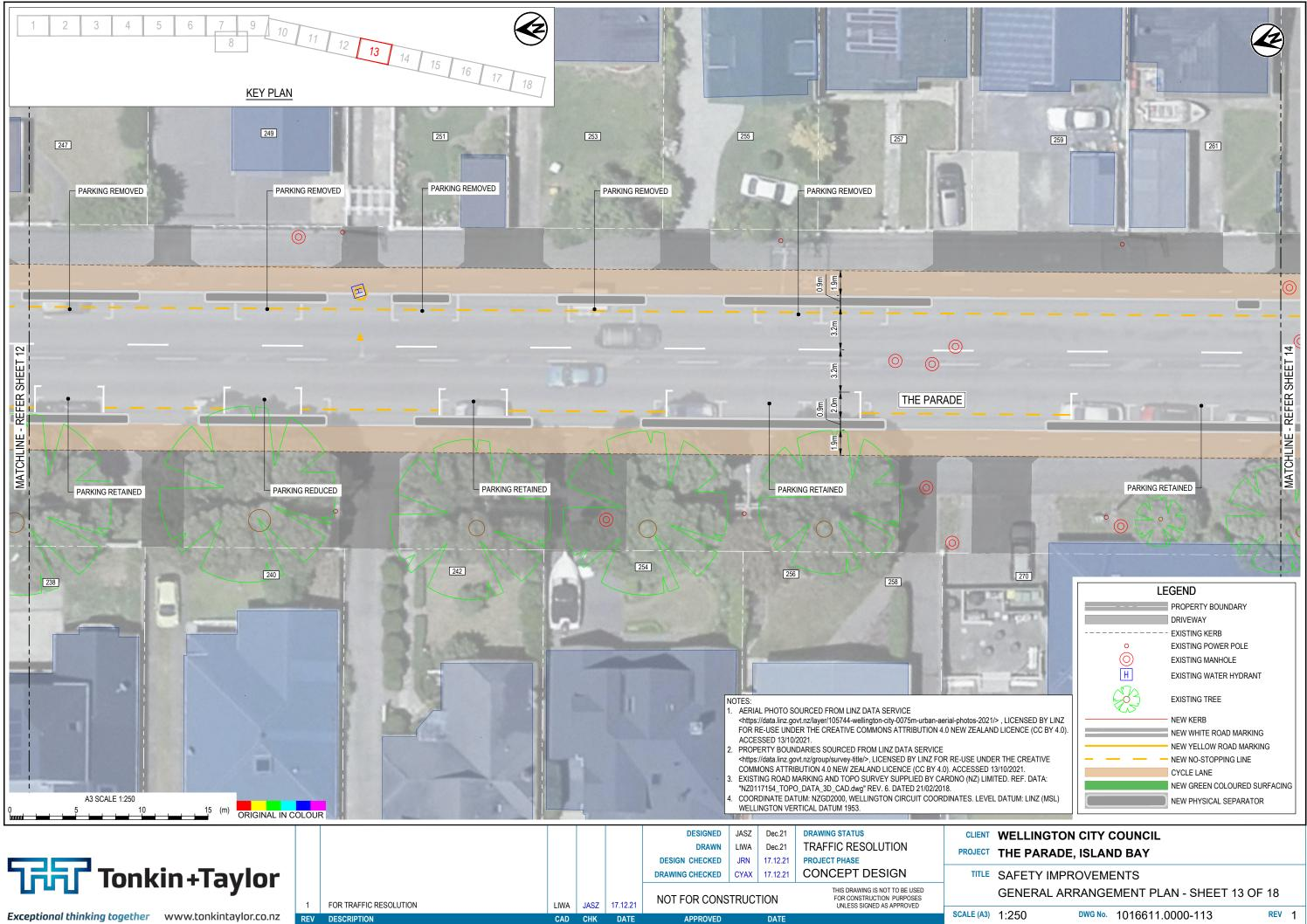
OPPORTUNITY TO IMPROVE THE BUS STOP BYPASS RAMP ALIGNMENT TBC DURING DETAILED DESIGN

ST RSEY

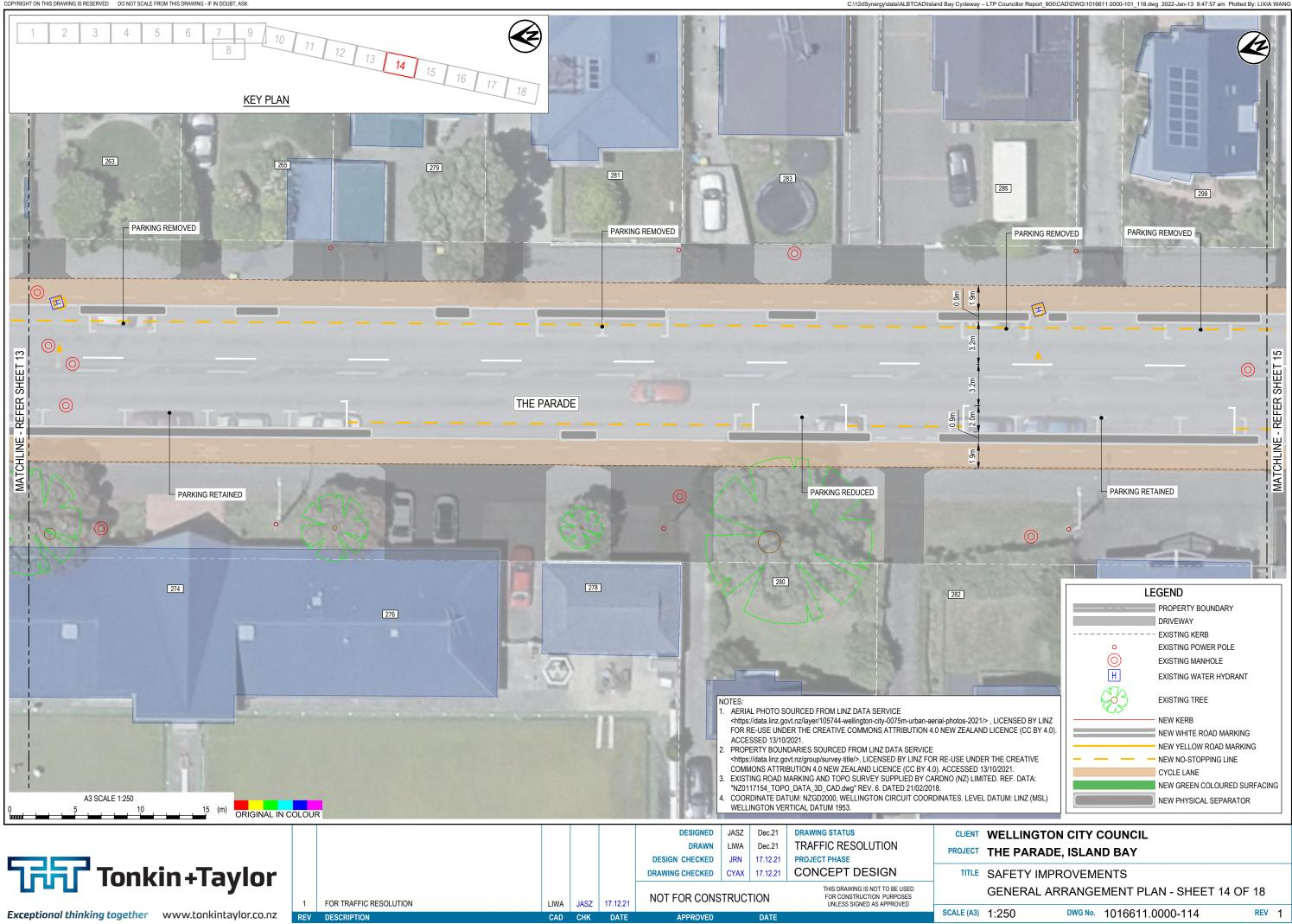
ШМ

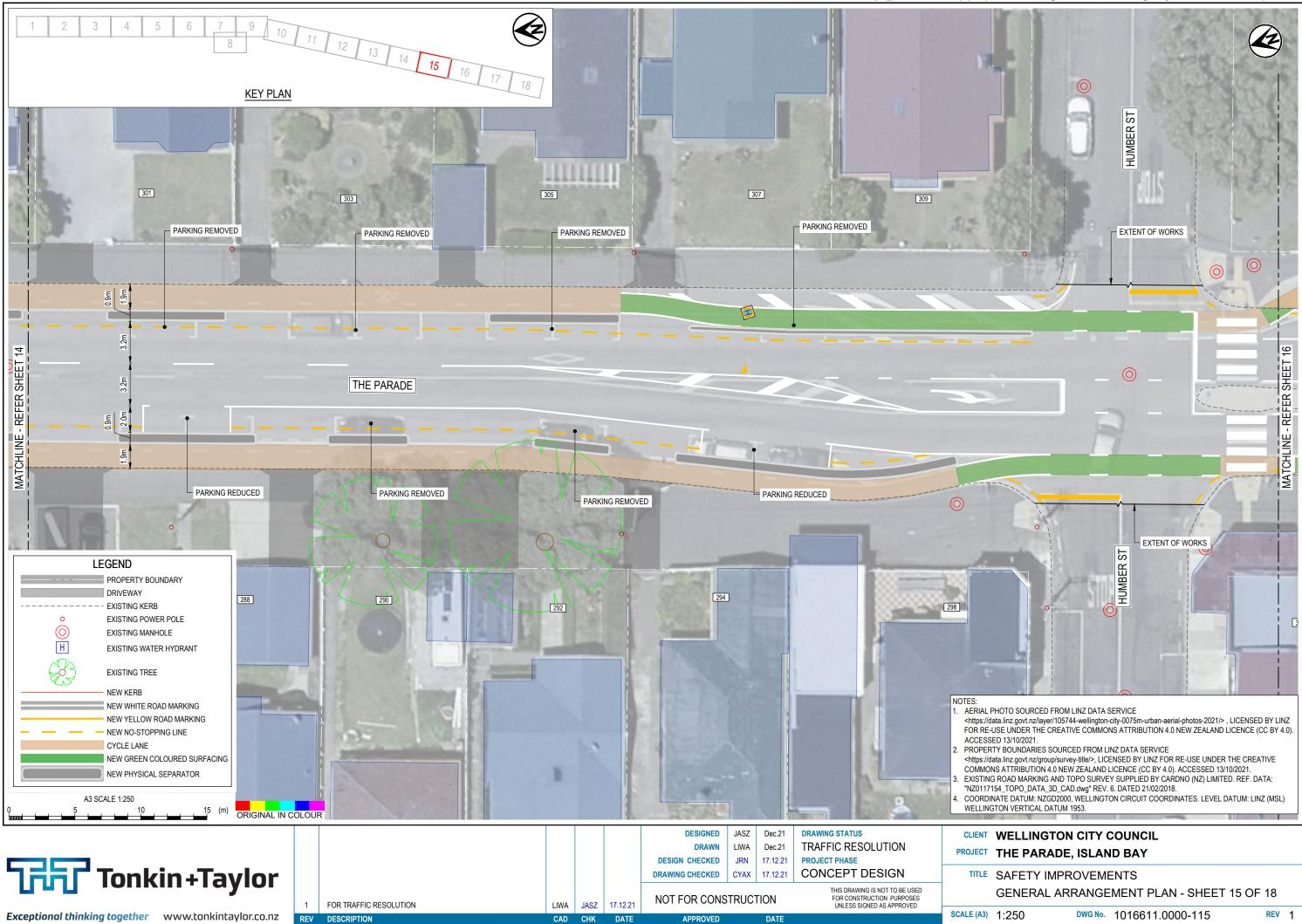
E

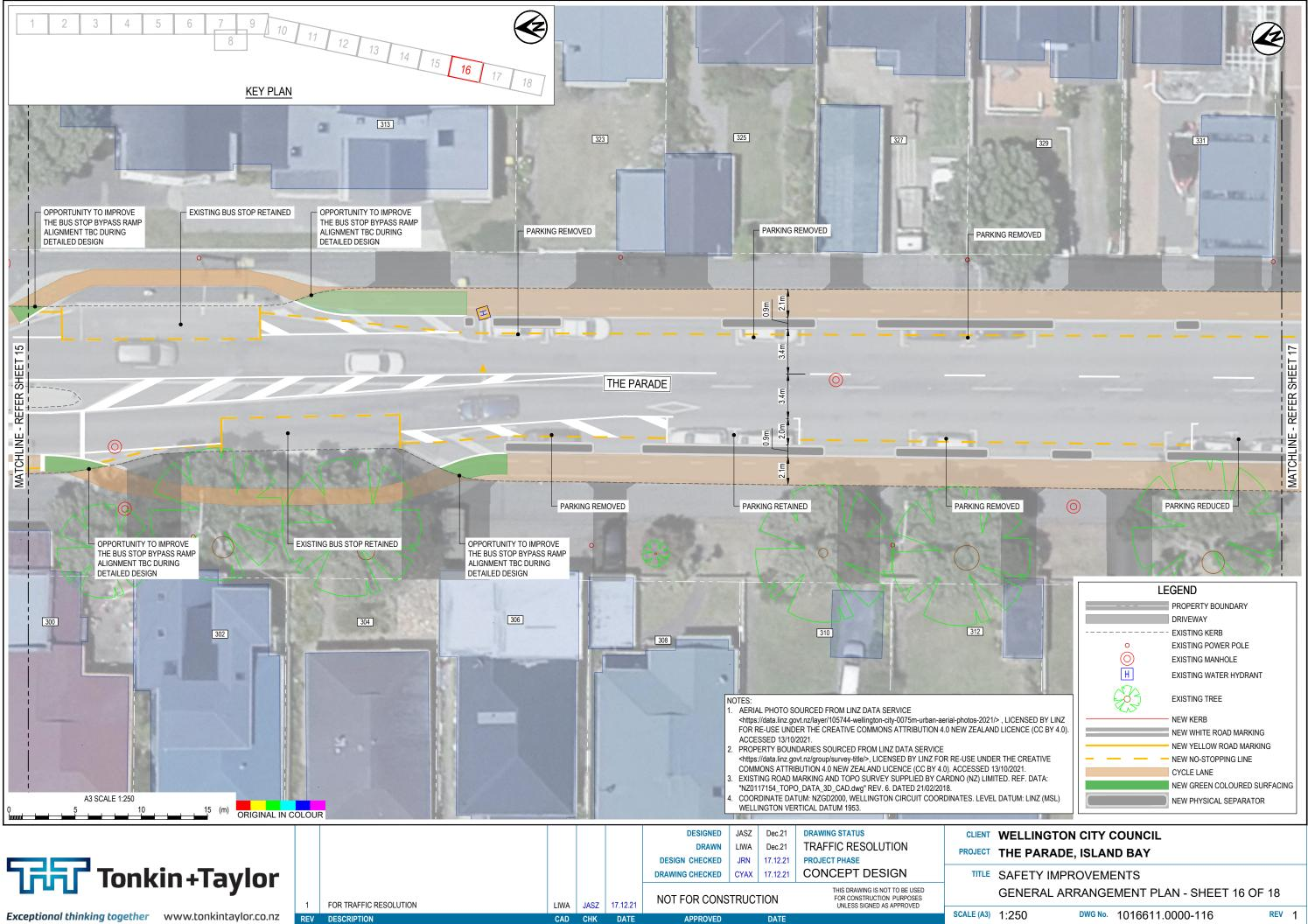


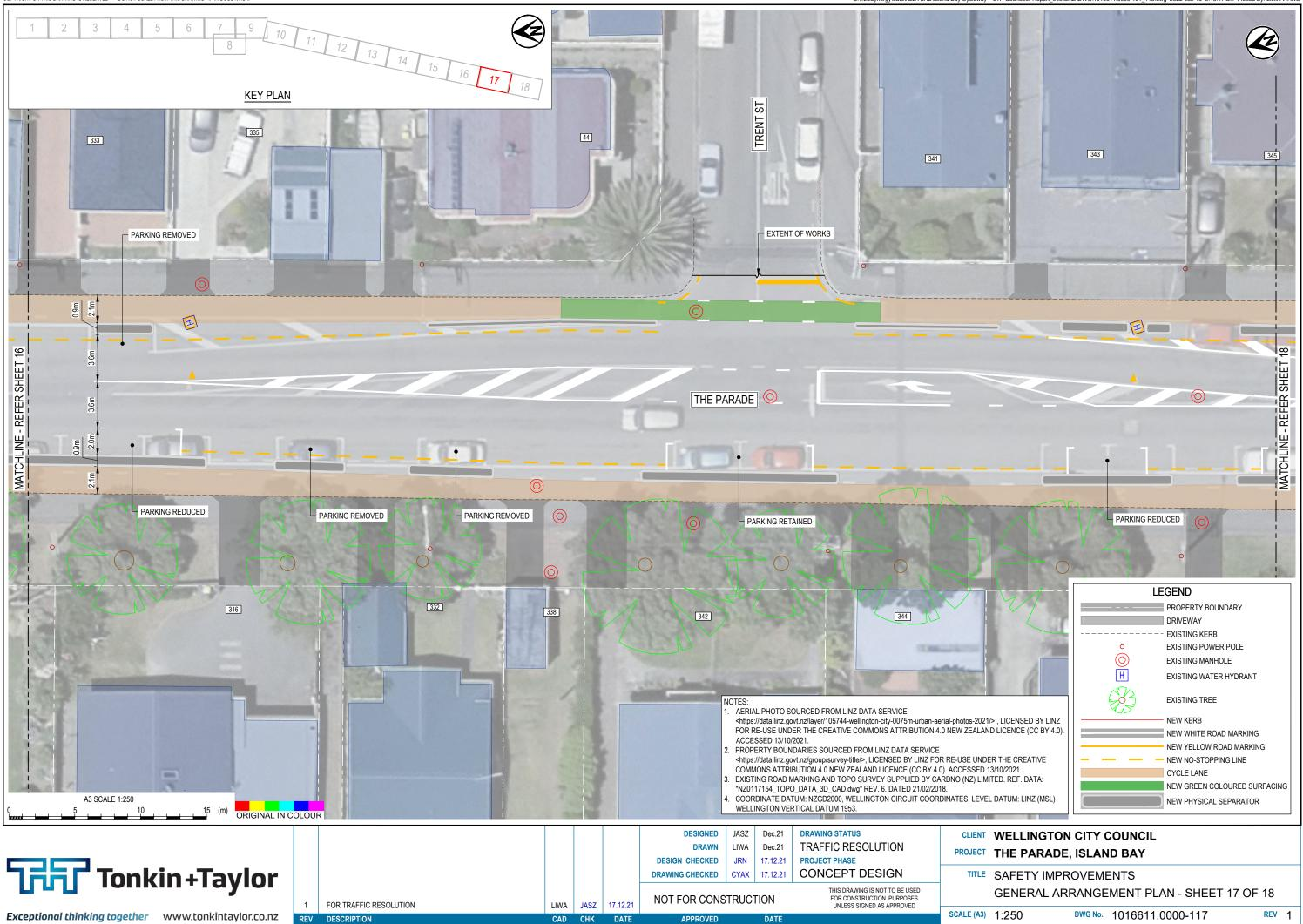


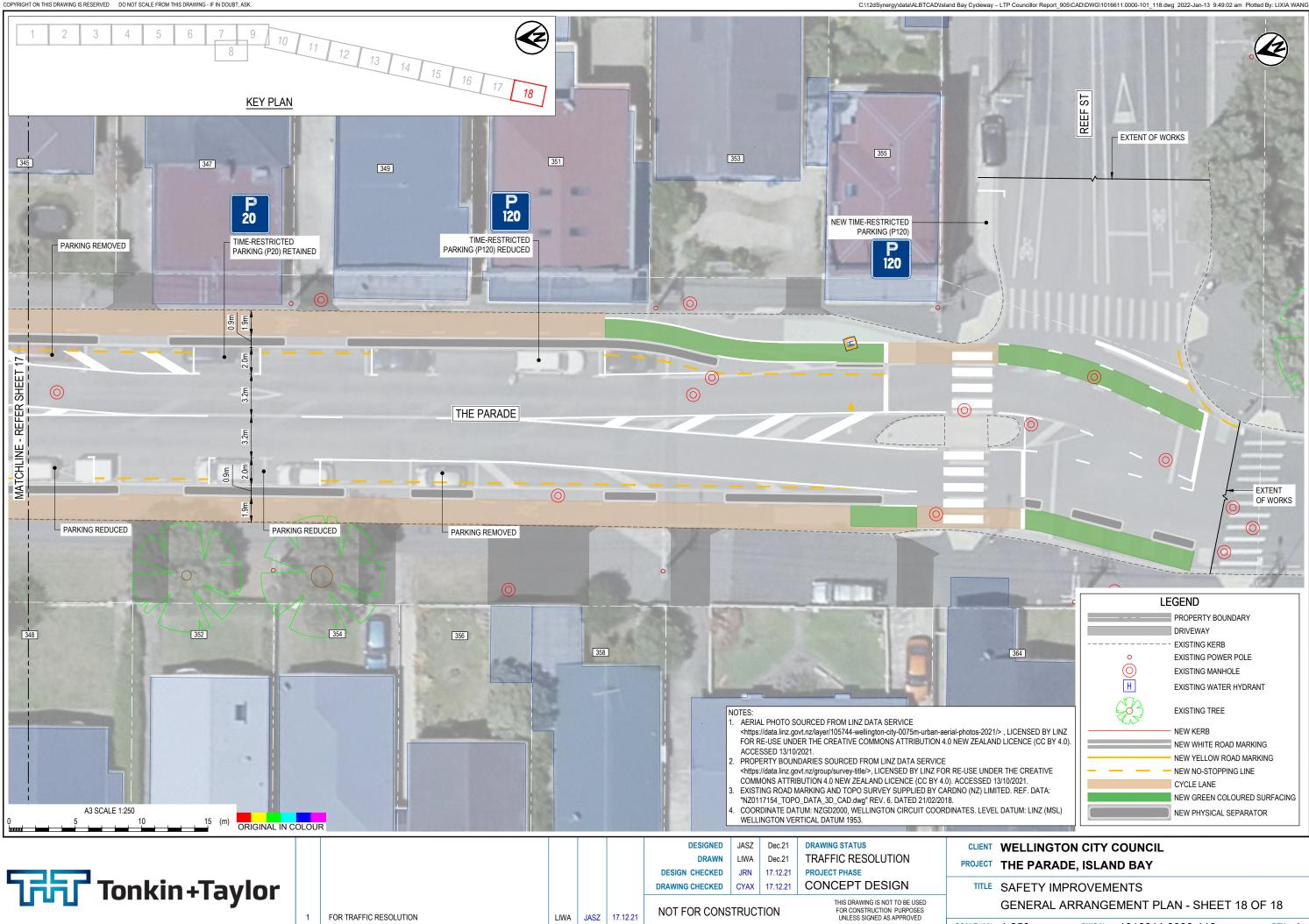
C:\12dSynergy\data\ALBTCAD\Island Bay Cycleway - LTP Councillor Report 905\CAD\DWG\1016611.0000-101_118.dwg 2022-Jan-13_9:47:41 am Plotted By: LIXIA WANG











REV DESCRIPTION

CAD СНК DATE

APPROVE

SCALE (A3) 1:250